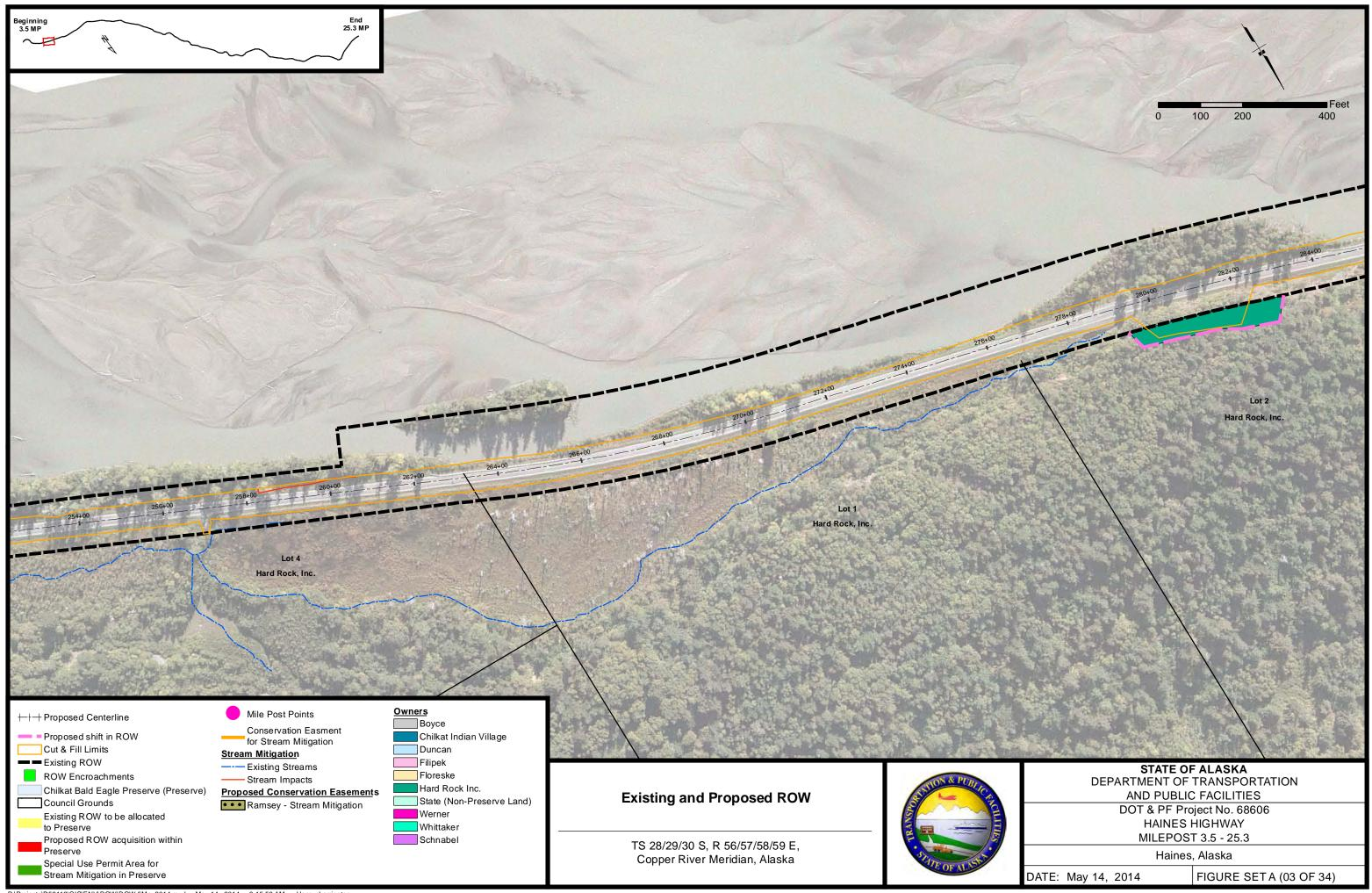
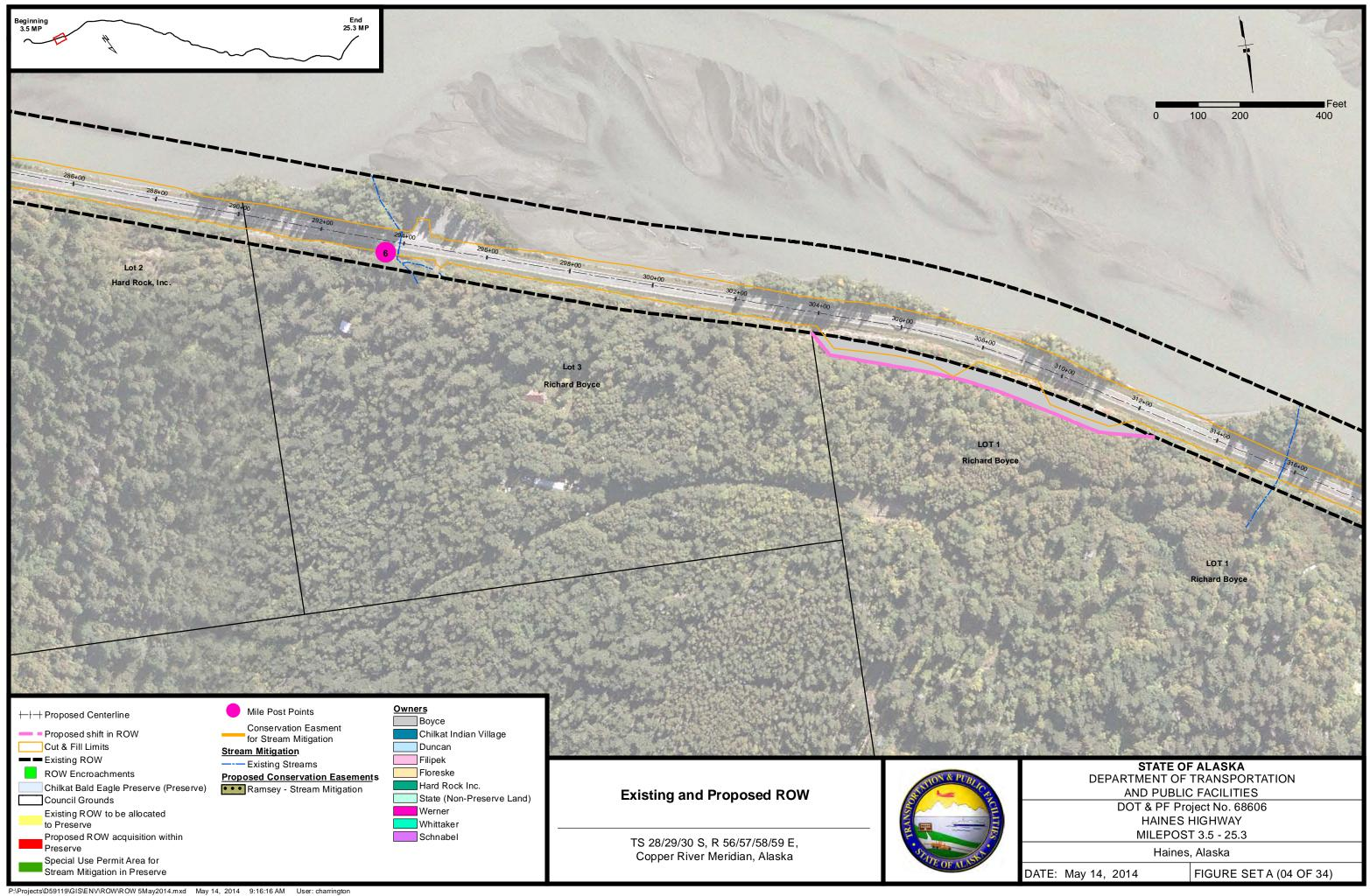


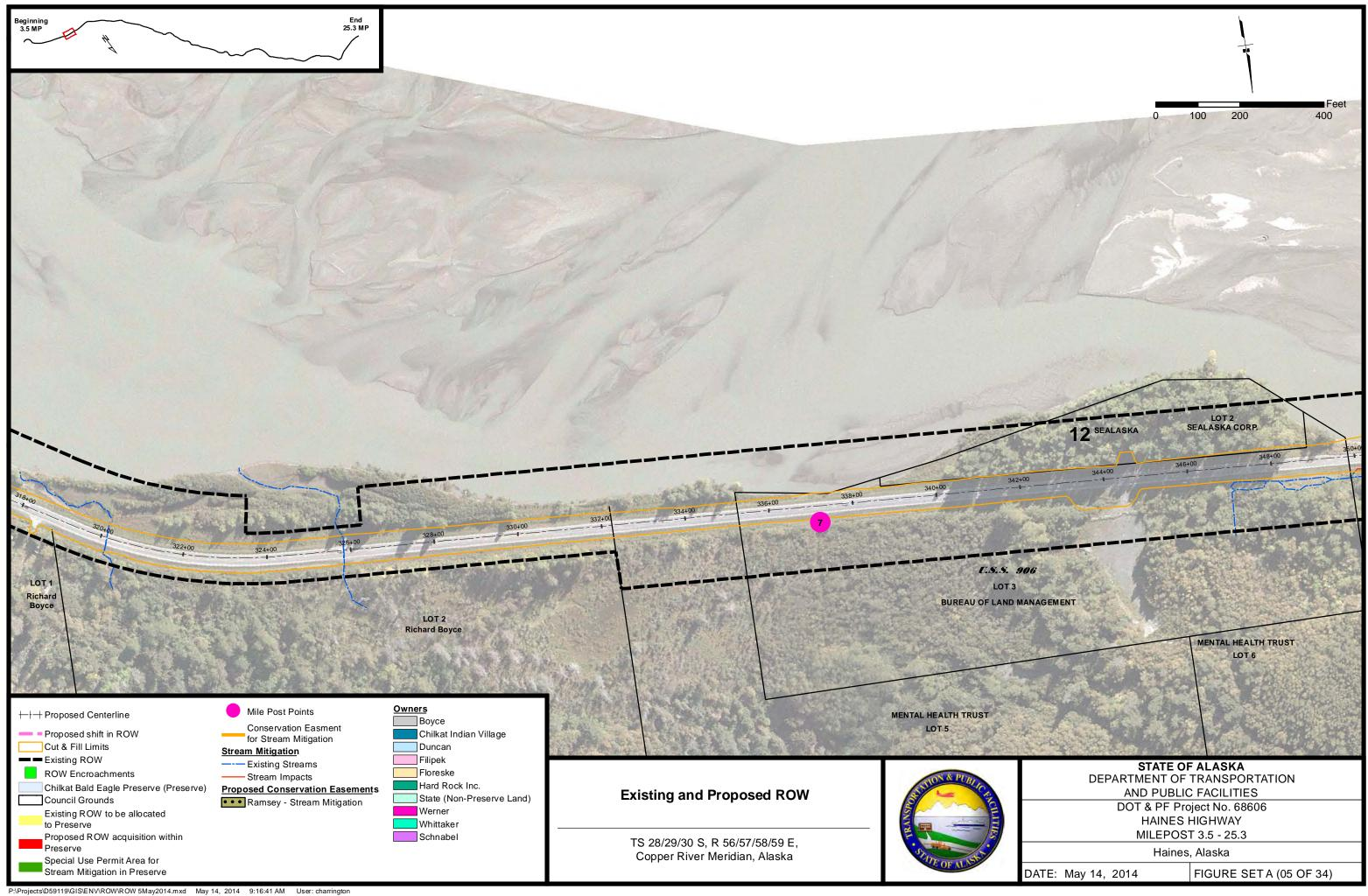
STATE OF ALASKA		
DEPARTMENT OF TRANSPORTATION		
AND PUBLIC FACILITIES		
DOT & PF Project No. 68606		
HAINES HIGHWAY		
MILEPOST 3.5 - 25.3		
Haines, Alaska		
DATE: July 08, 2015 FIGURE SET A (02 OF 34)		

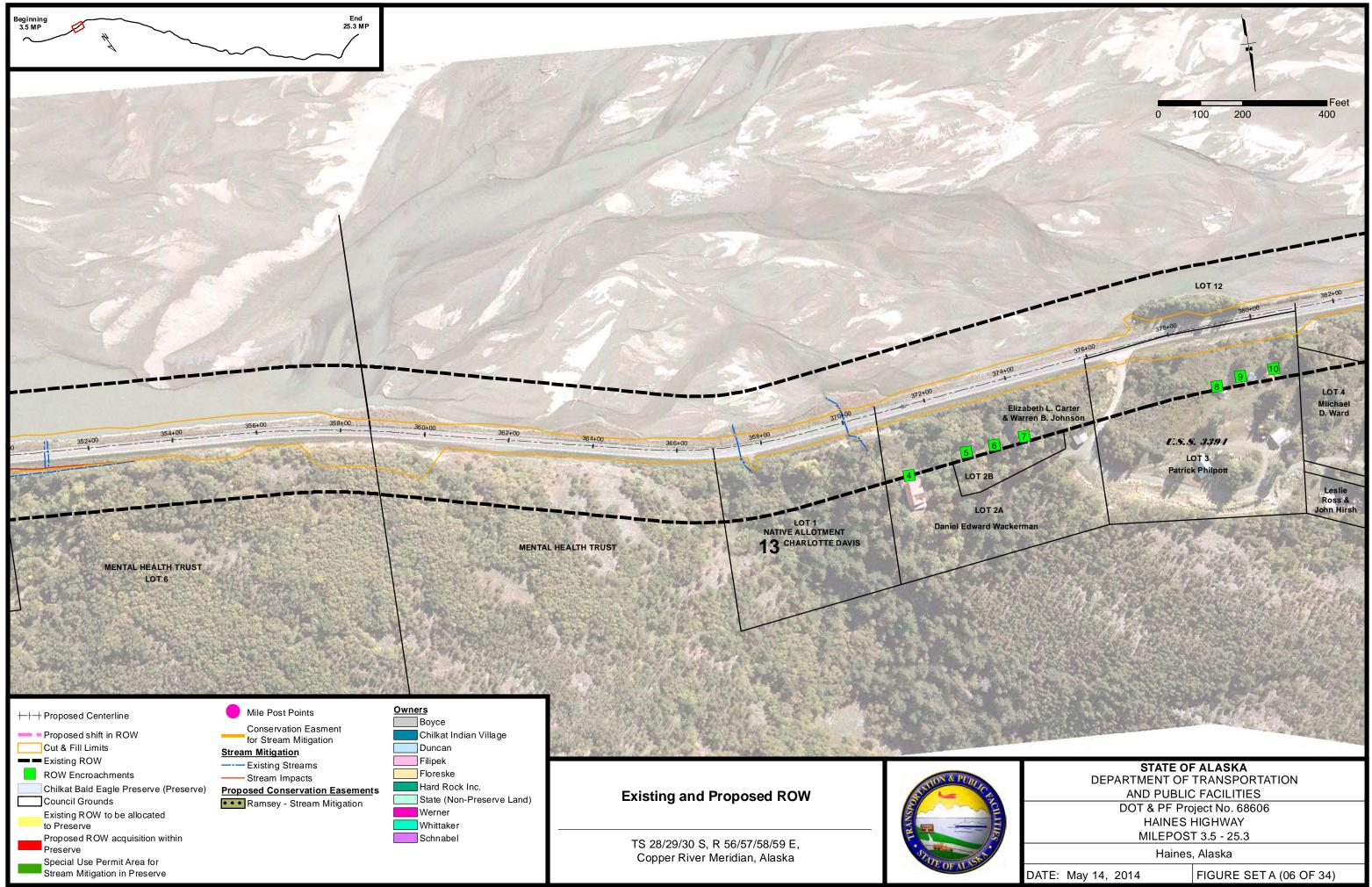


P:\Projects\D59119\GIS\ENV\ROW\ROW 5May2014.mxd May 14, 2014 9:15:53 AM User: charrington

DATE: May 14, 2014	FIGURE SET A (03 OF 34)
--------------------	-------------------------

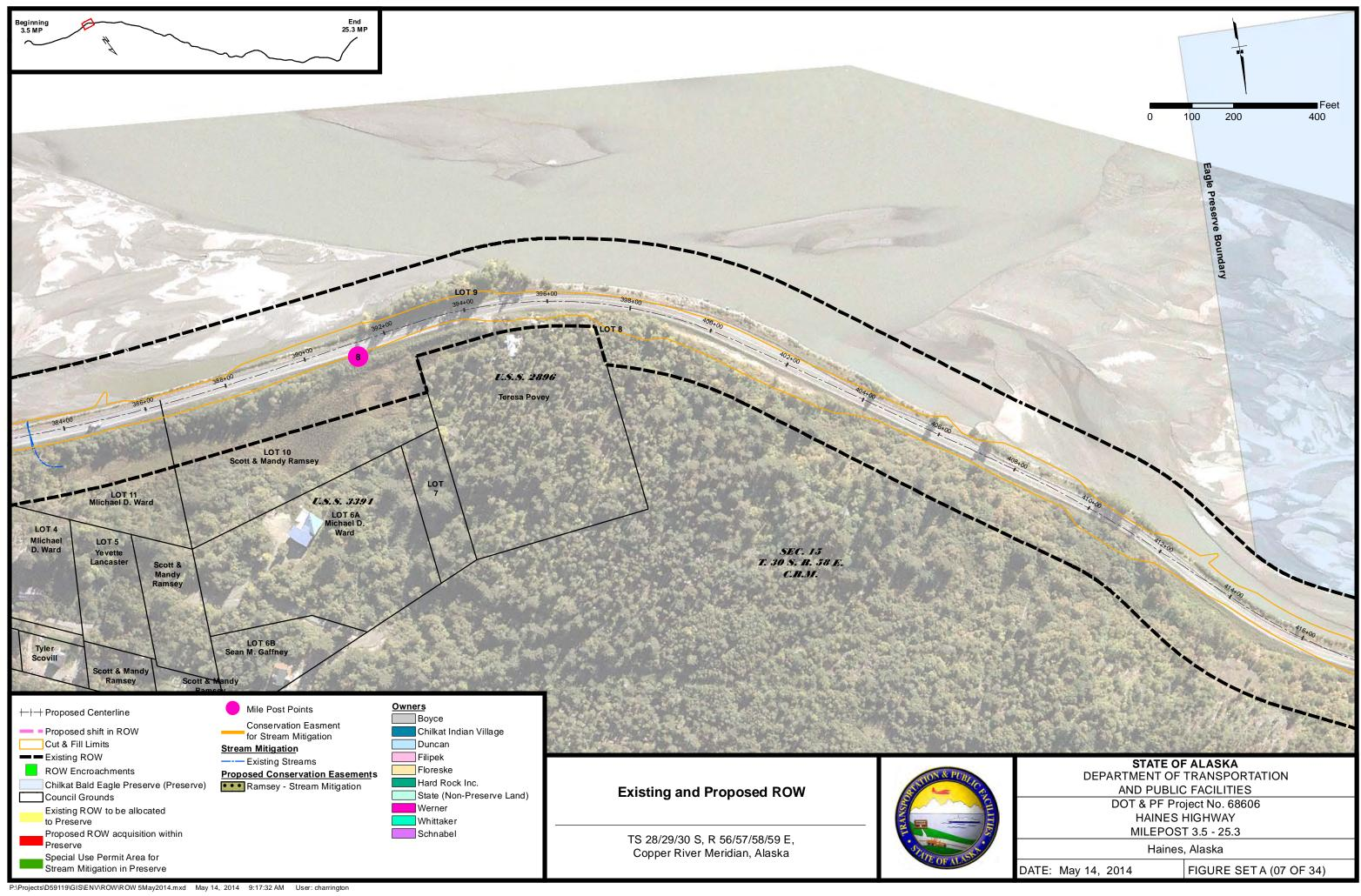


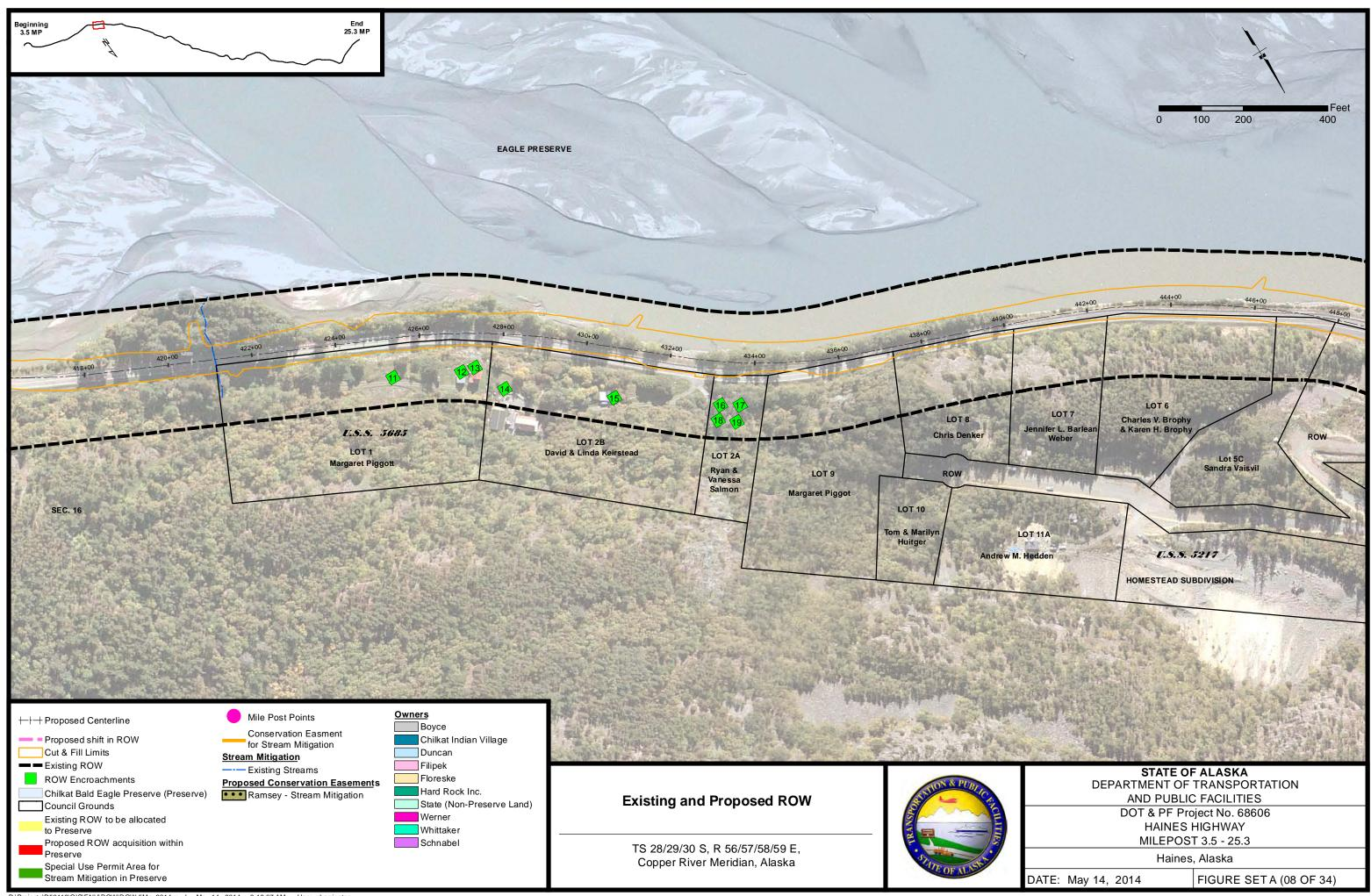




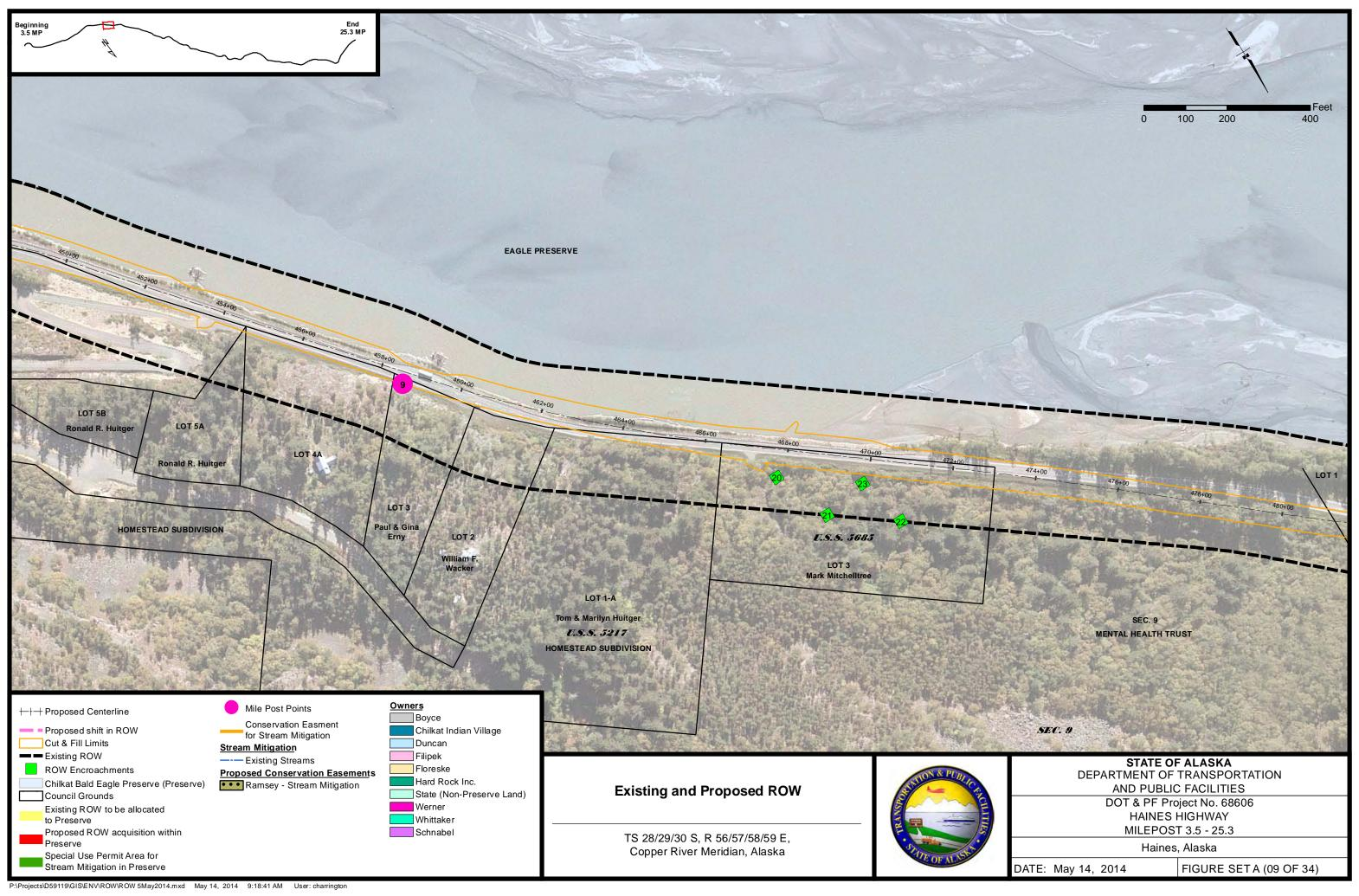
P:\Projects\D59119\GIS\ENV\ROW\ROW 5May2014.mxd May 14, 2014 9:17:06 AM User: charrington

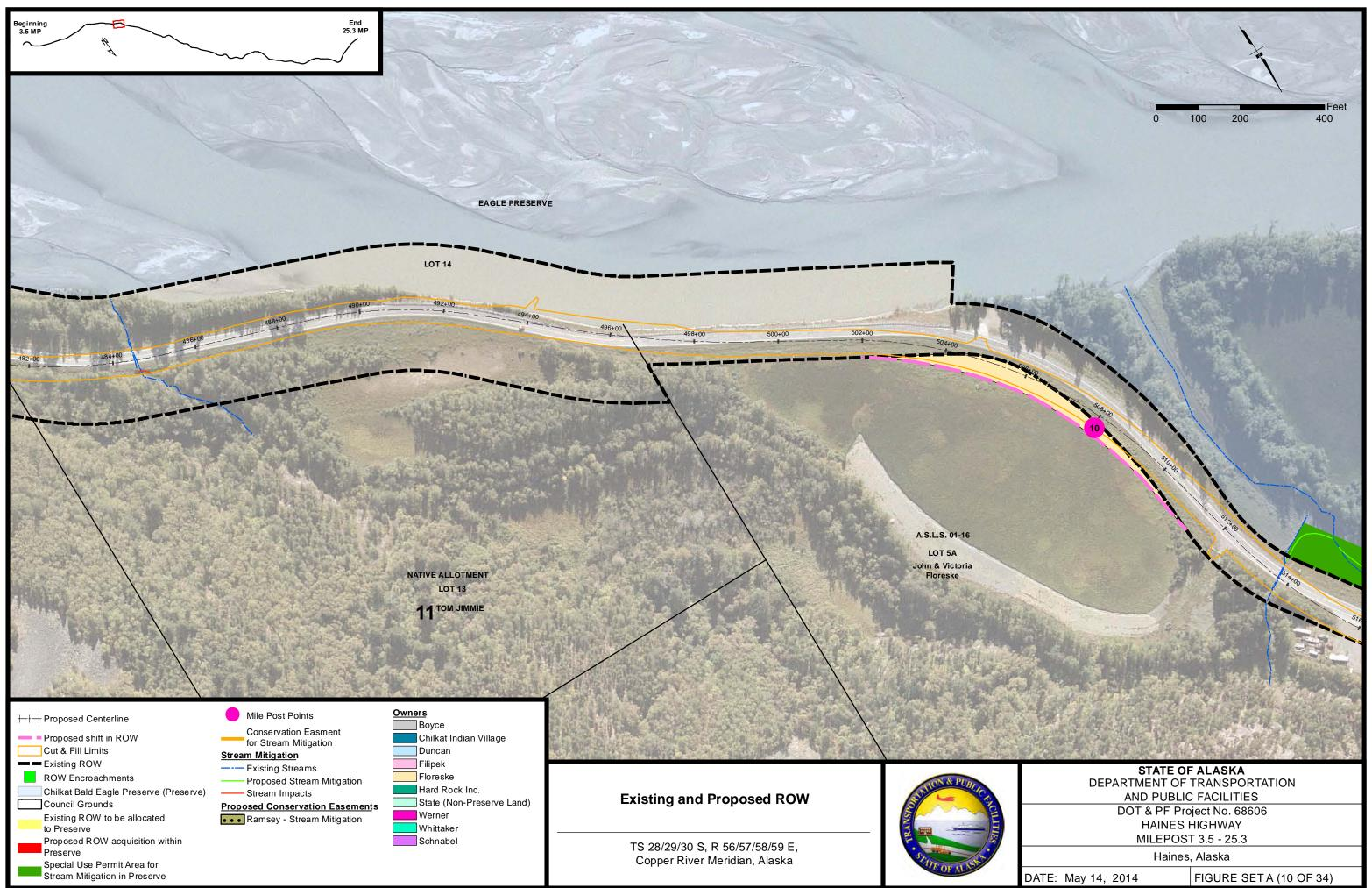
names, Alaska	
DATE: May 14, 2014	FIGURE SETA (06 OF 34)





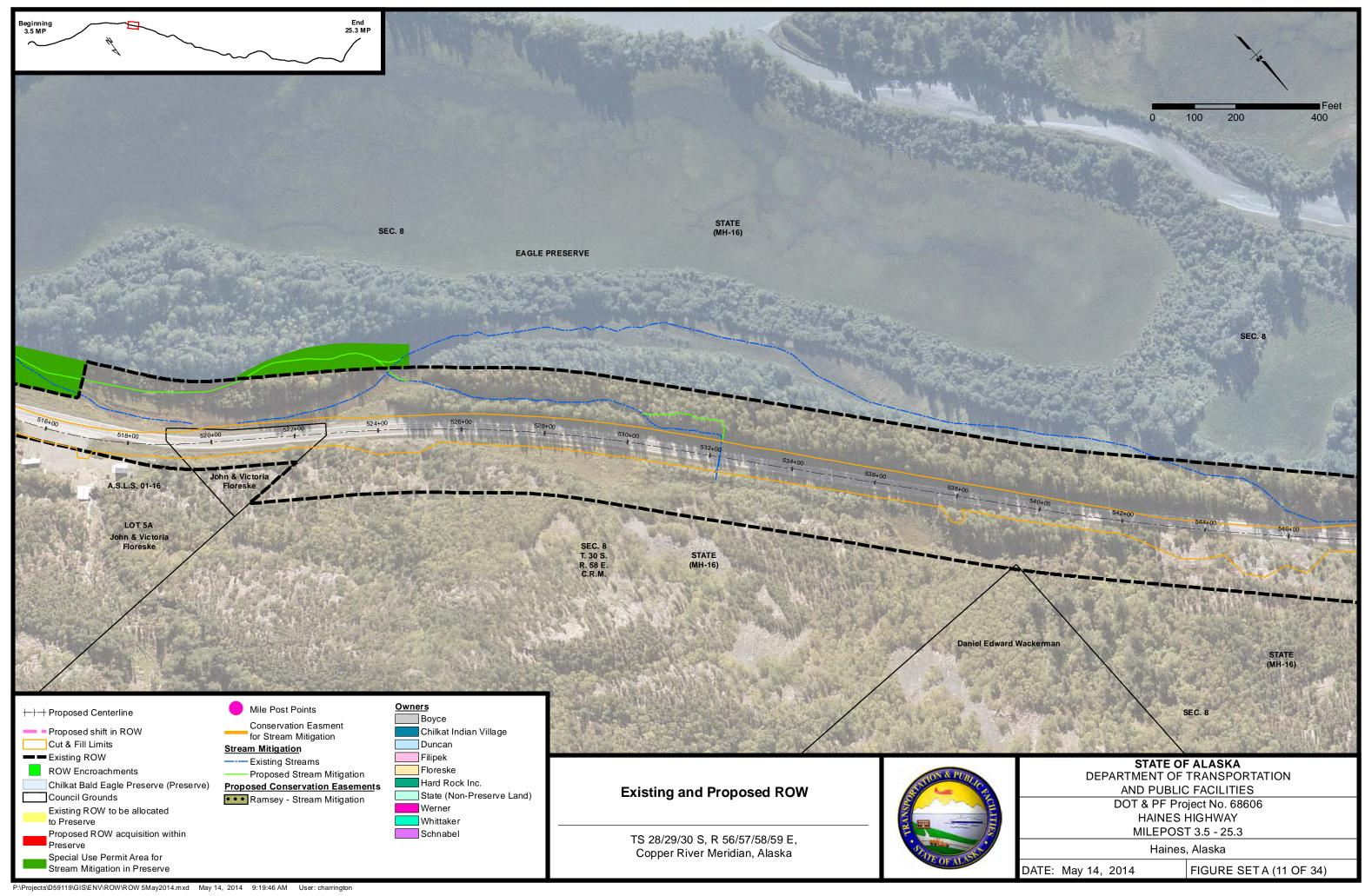
P:\Projects\D59119\GIS\ENV\ROW\ROW 5May2014.mxd May 14, 2014 9:18:07 AM User: charrington

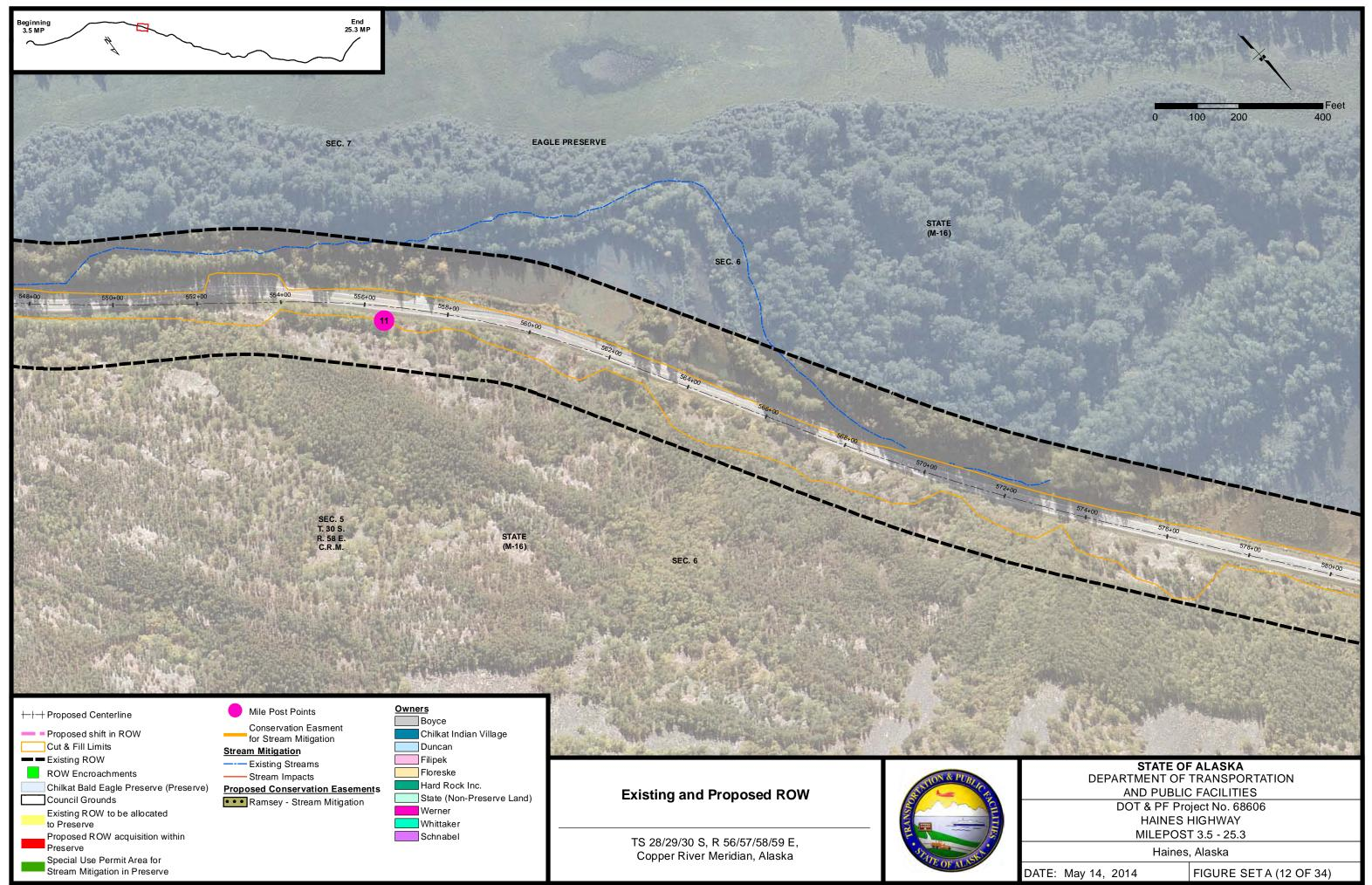




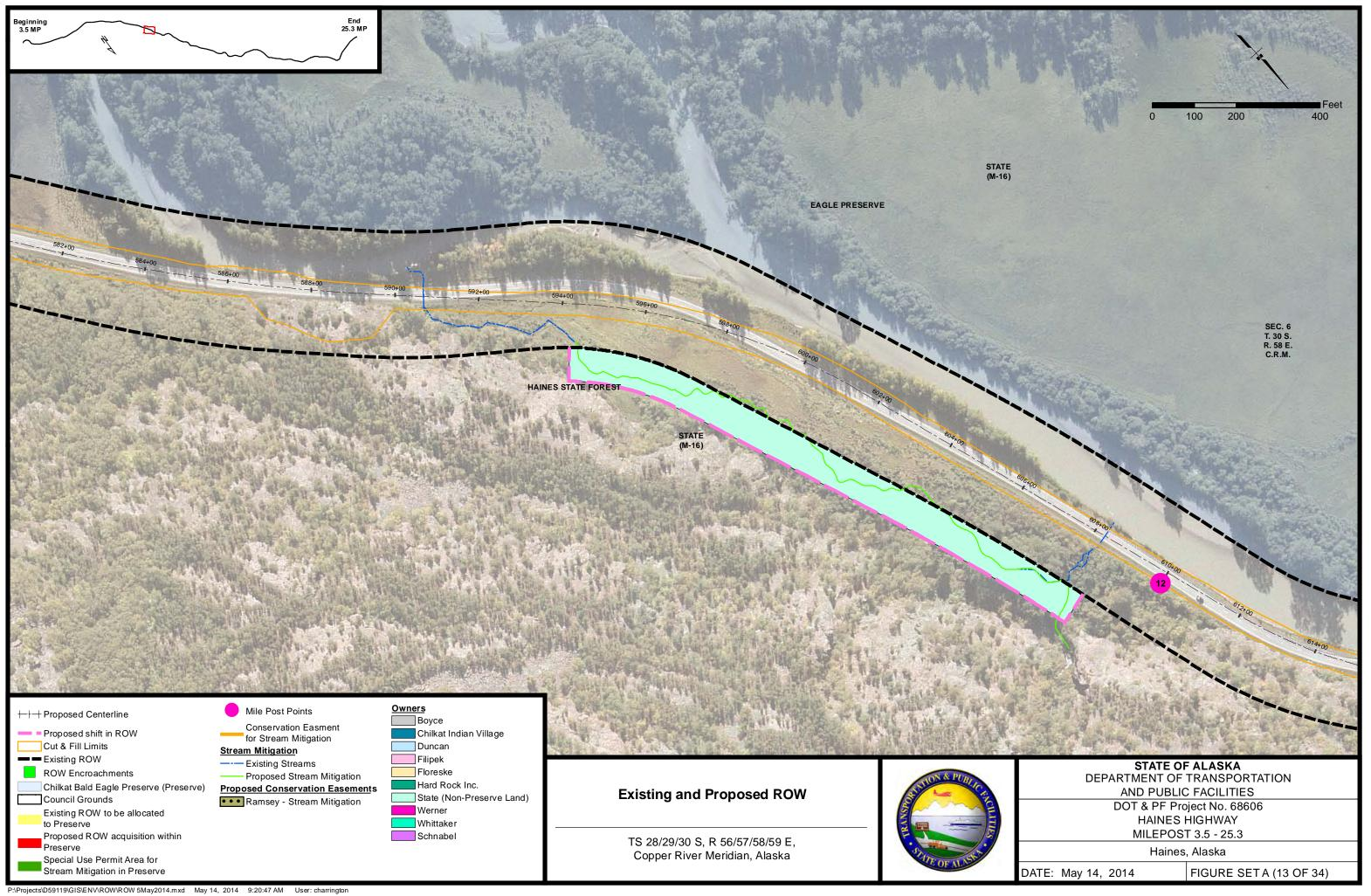
P:\Projects\D59119\GIS\ENV\ROW\ROW 5May2014.mxd May 14, 2014 9:19:14 AM User: charrington

DATE: May 14, 2014	FIGURE SETA (10 OF 34)
--------------------	------------------------

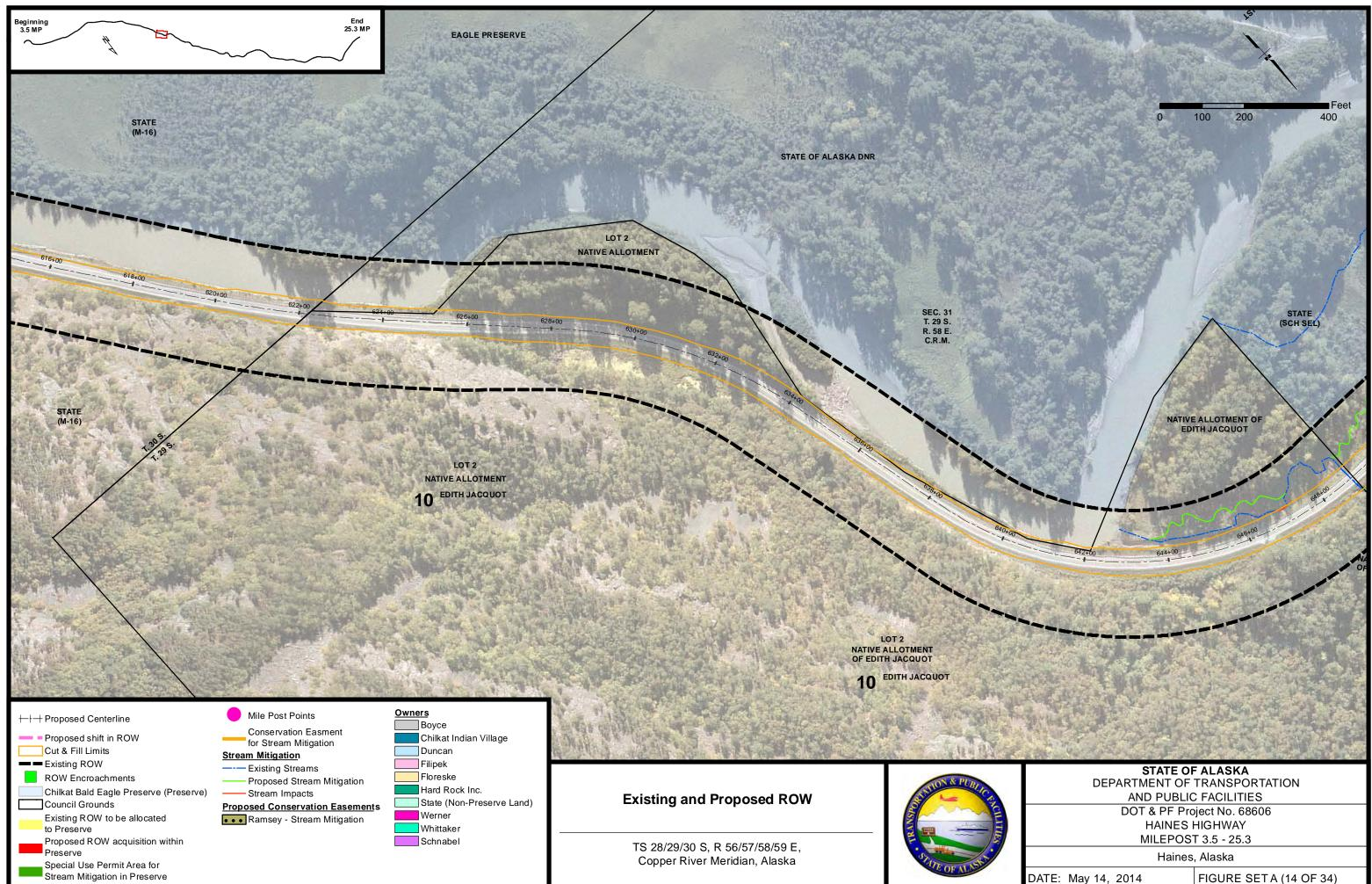




P:\Projects\D59119\GIS\ENV\ROW\ROW 5May2014.mxd May 14, 2014 9:20:18 AM User: charrington

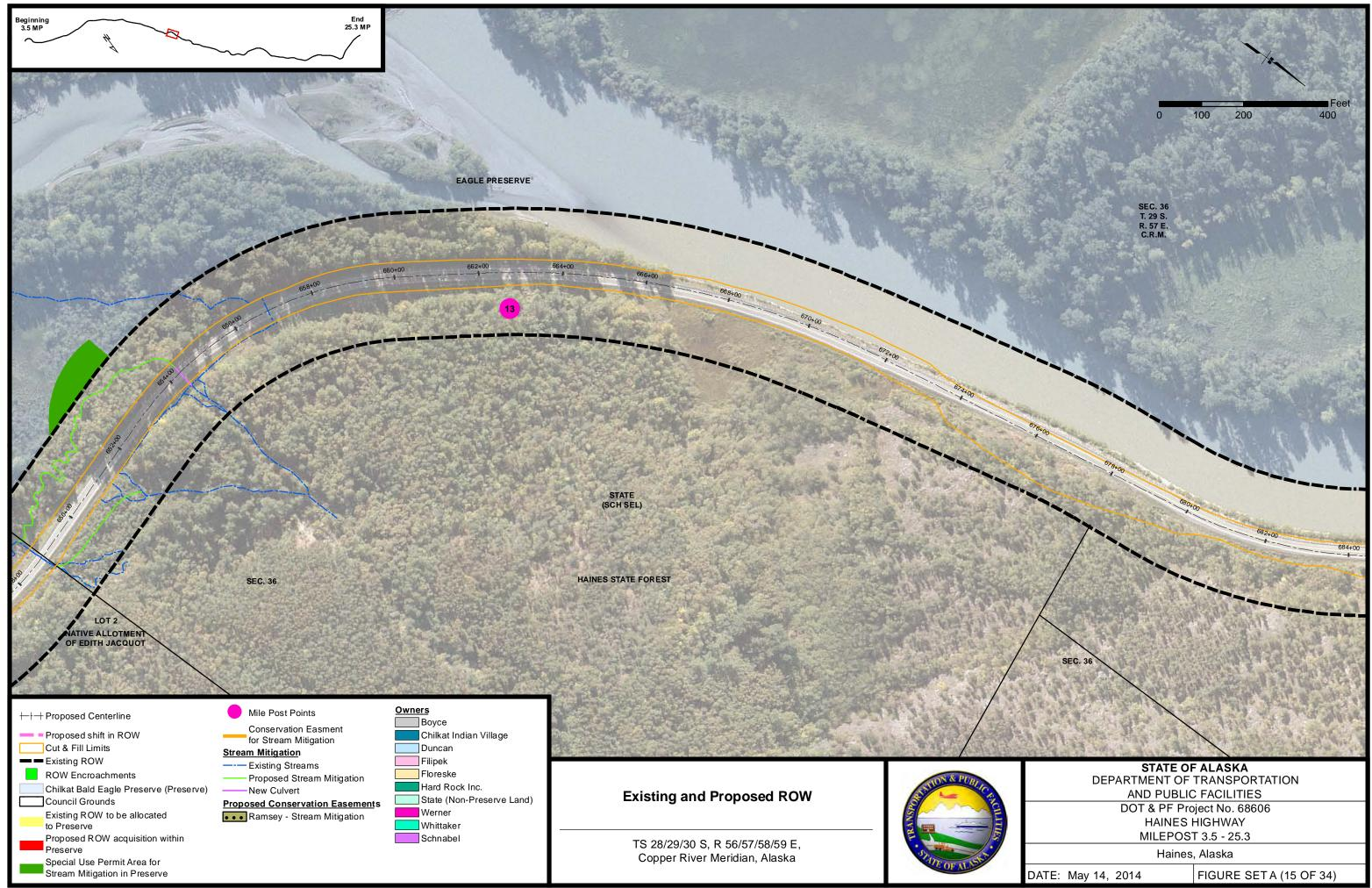






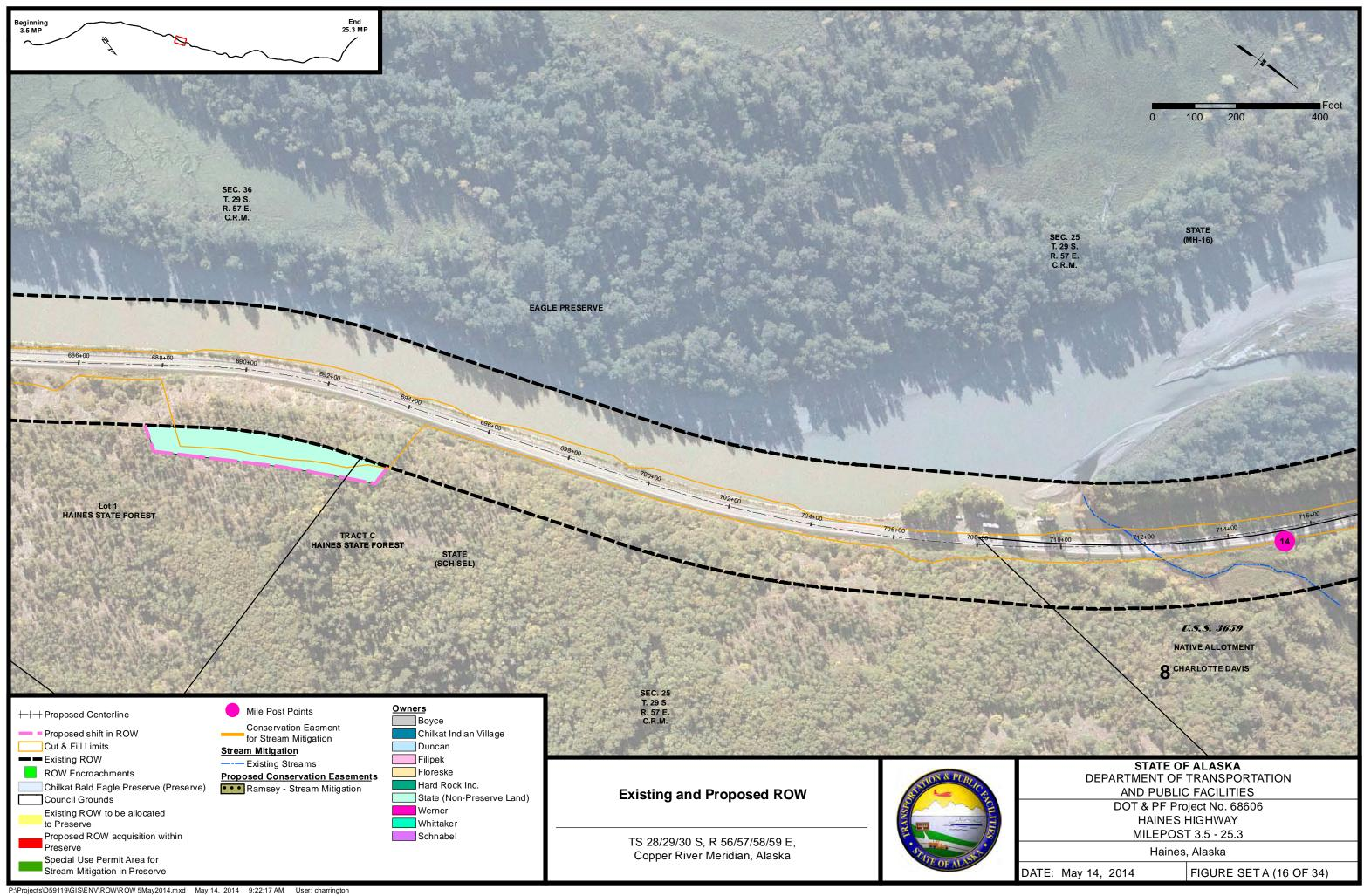
P:\Projects\D59119\GIS\ENV\ROW\ROW 5May2014.mxd May 14, 2014 9:21:18 AM User: charrington

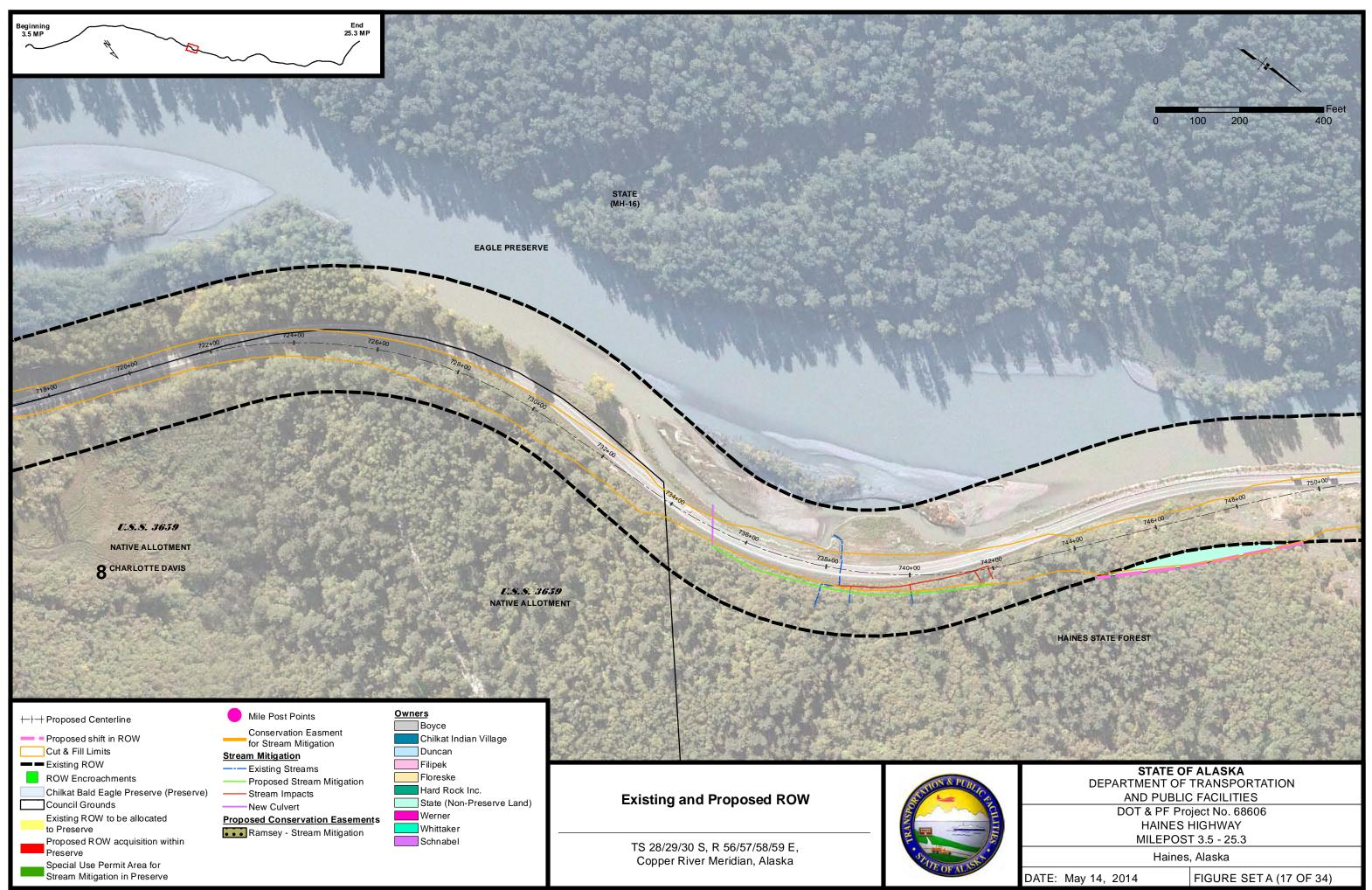
DATE: May 14, 2014	FIGURE SETA (14 OF 34)
--------------------	------------------------



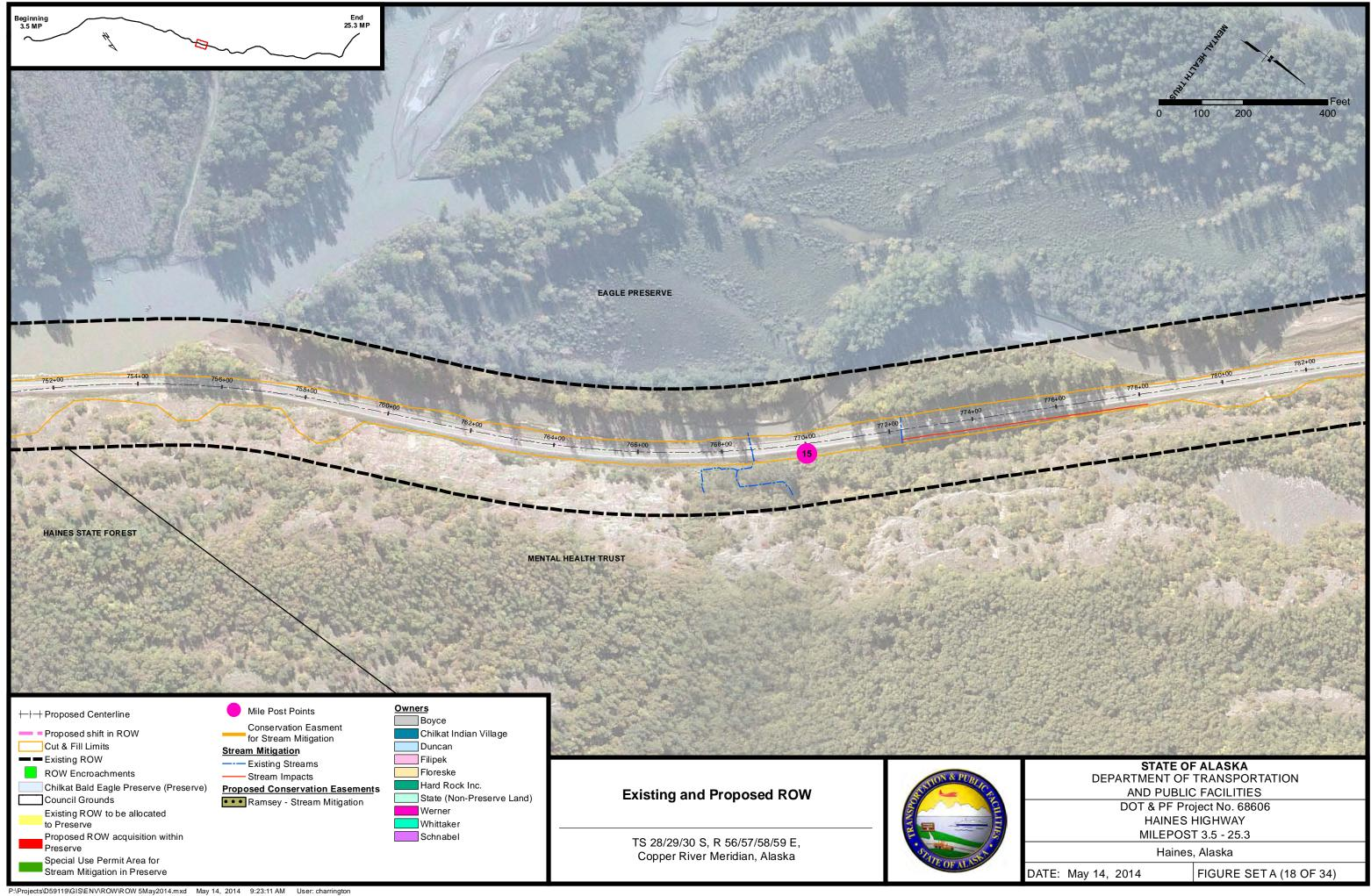
P:\Projects\D59119\GIS\ENV\ROW\ROW 5May2014.mxd May 14, 2014 9:21:48 AM User: charrington

DATE: May 14, 2014	FIGURE SETA (15 OF 34)
--------------------	------------------------

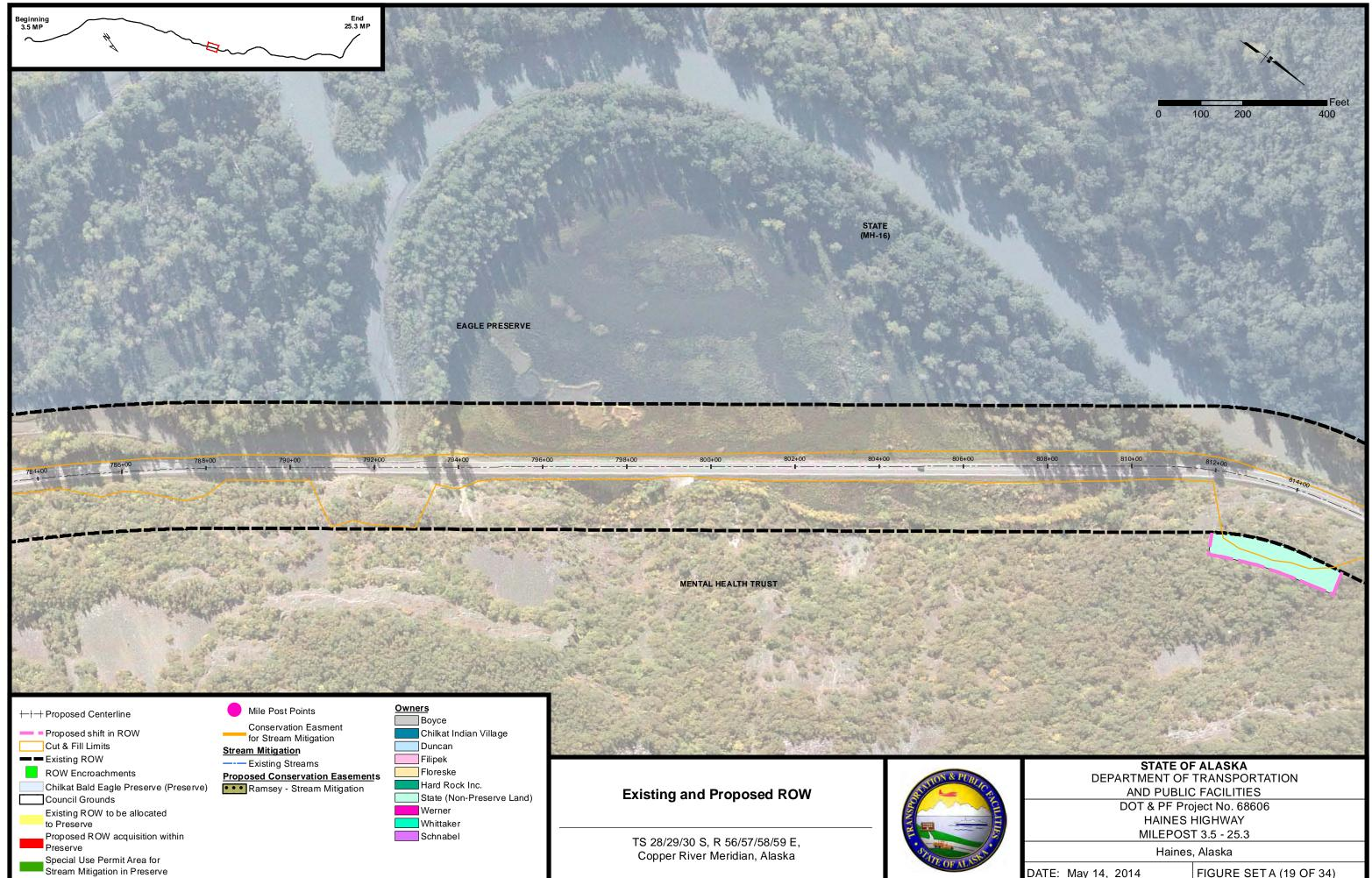




P:\Projects\D59119\GIS\ENV\ROW\ROW 5May2014.mxd May 14, 2014 9:22:45 AM User: charrington

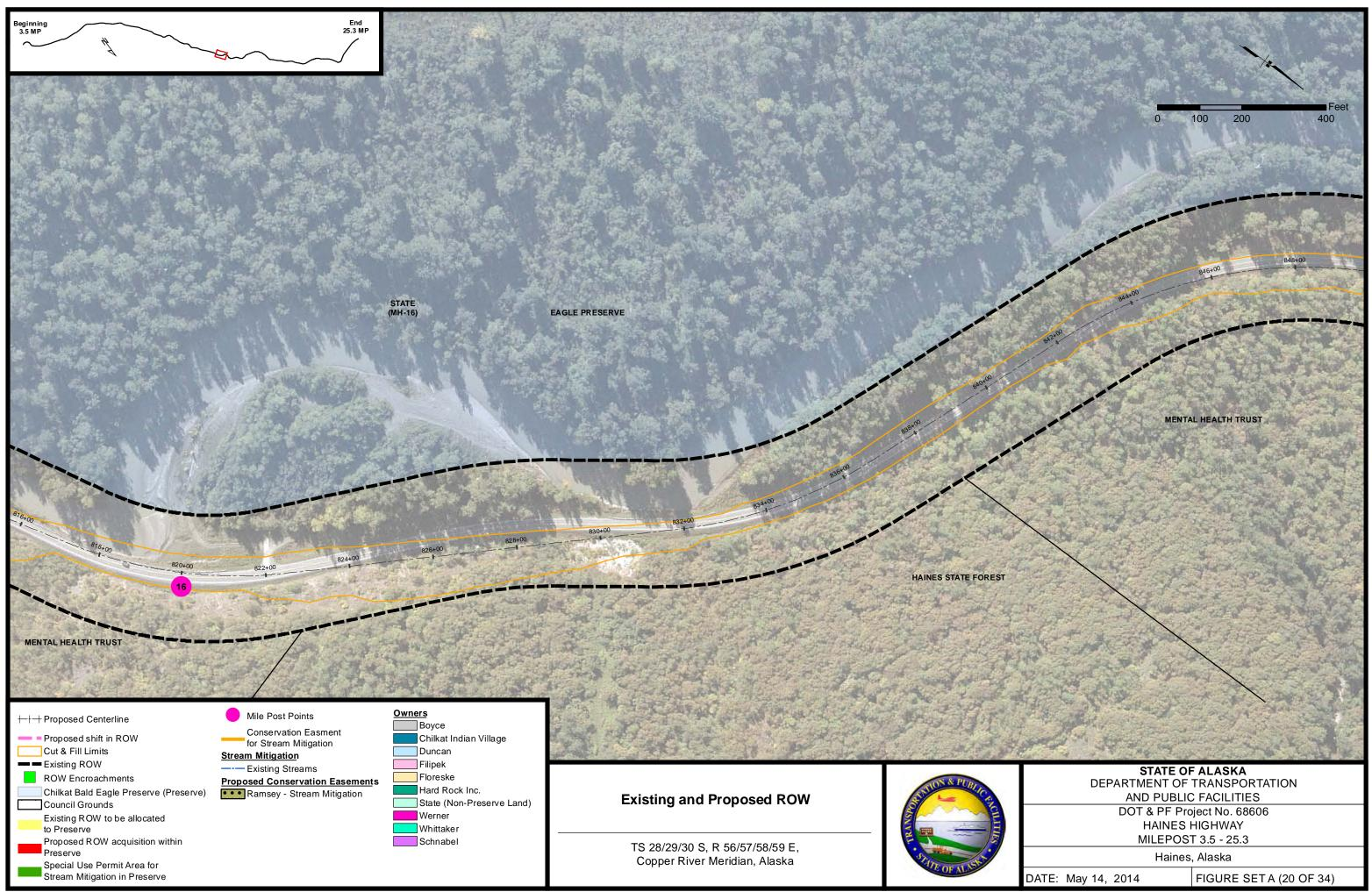


DATE: May 14, 2014 FIGURE SETA (18	May 14, 2014 FIGURE SET A (18 OF 34)
------------------------------------	--------------------------------------



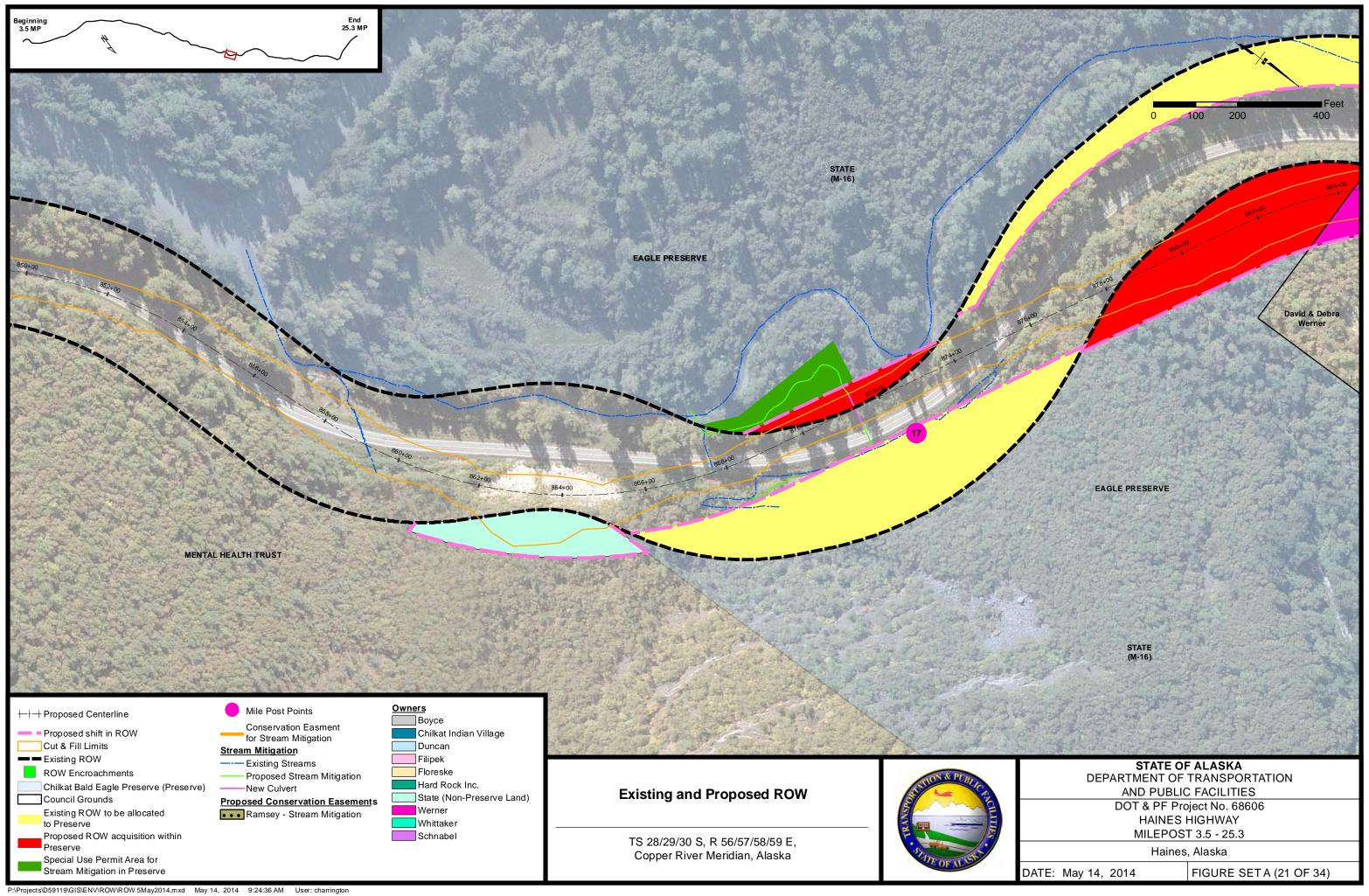
P:\Projects\D59119\GIS\ENV\ROW\ROW 5May2014.mxd May 14, 2014 9:23:38 AM User: charrington

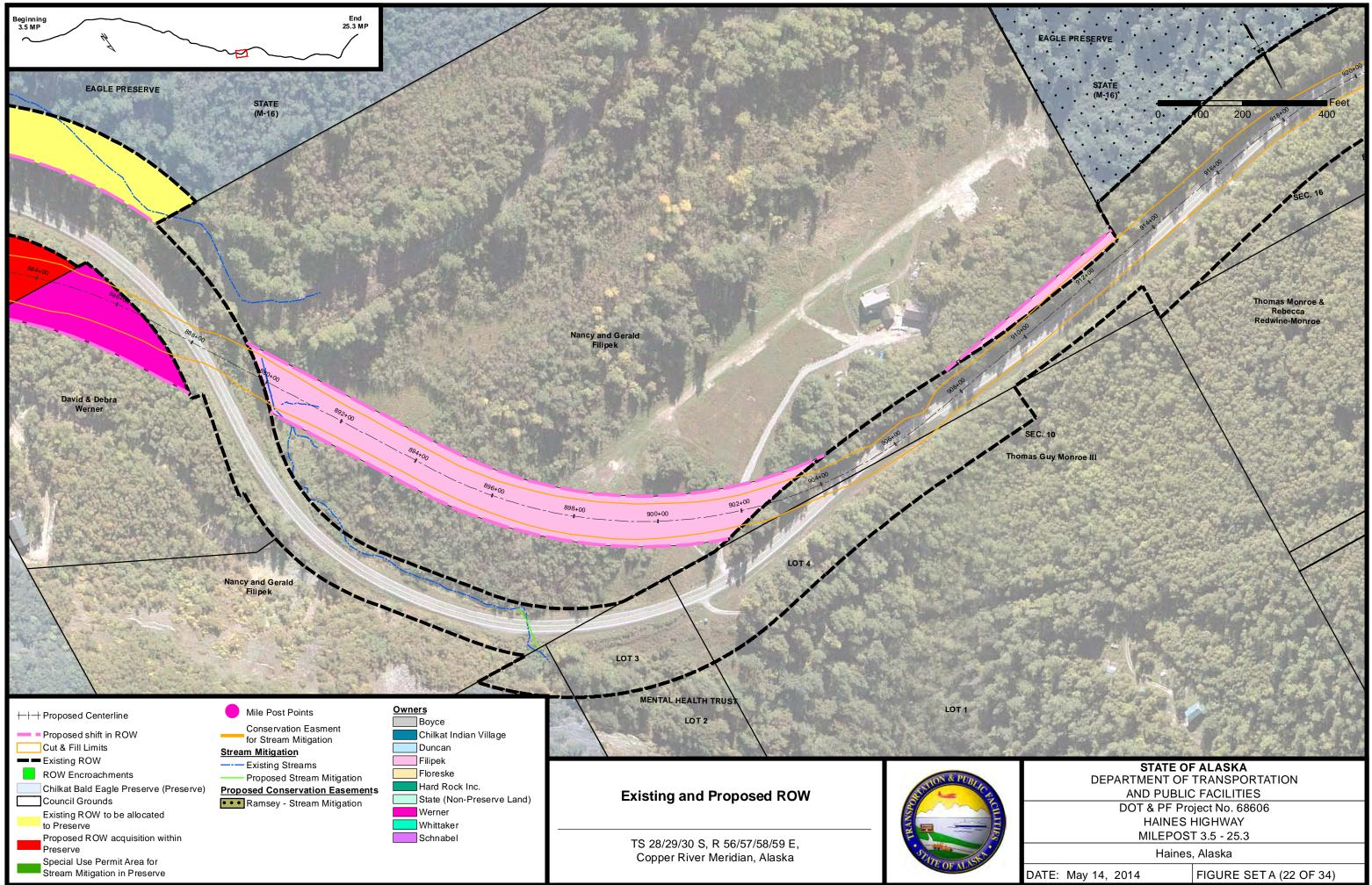
DATE: May 14, 2014	FIGURE SETA (19 OF 34)
--------------------	------------------------



P:\Projects\D59119\GIS\ENV\ROW\ROW 5May2014.mxd May 14, 2014 9:24:05 AM User: charrington

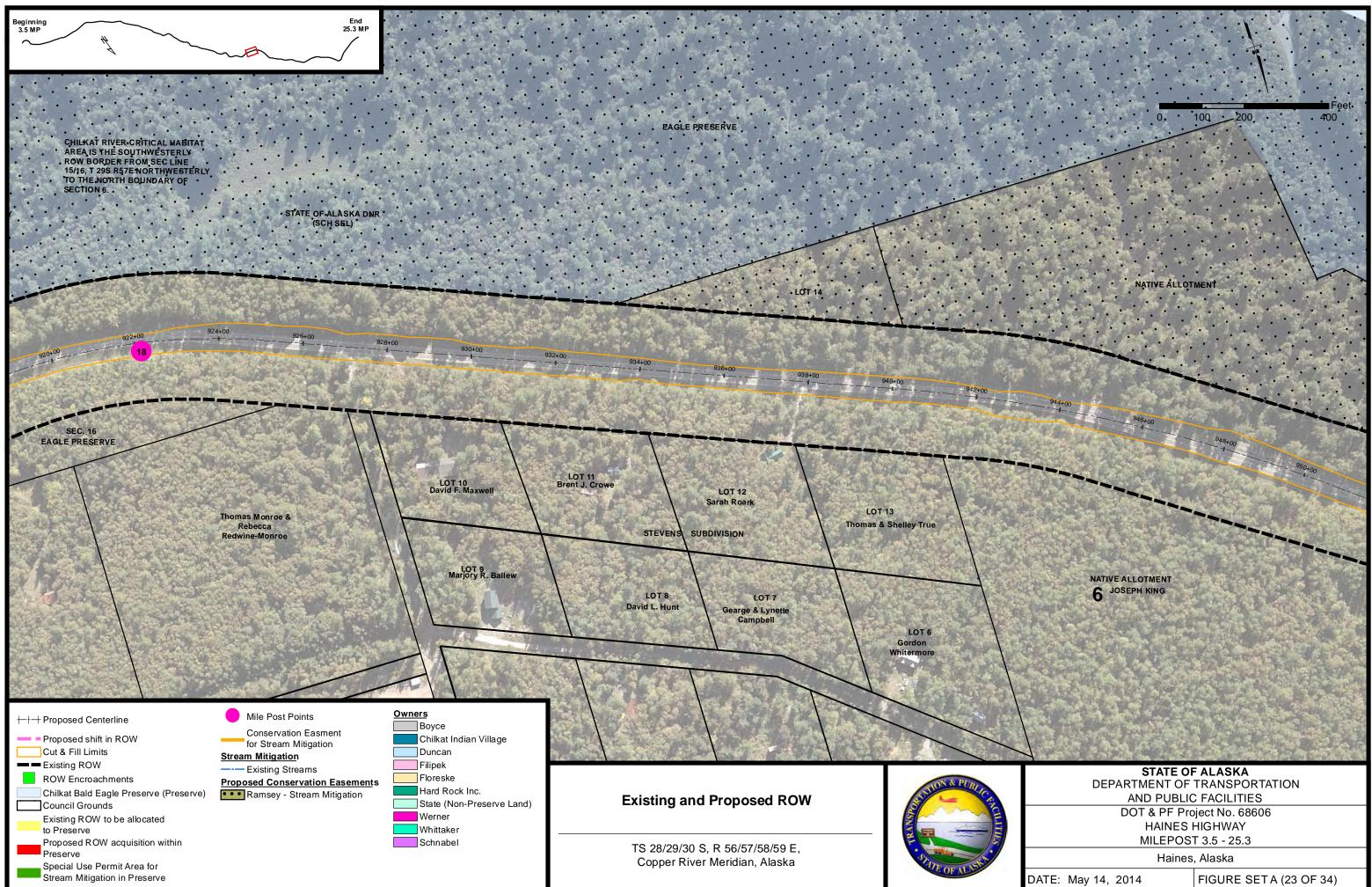
DATE: May 14, 2014	FIGURE SETA (20 OF 34)
--------------------	------------------------





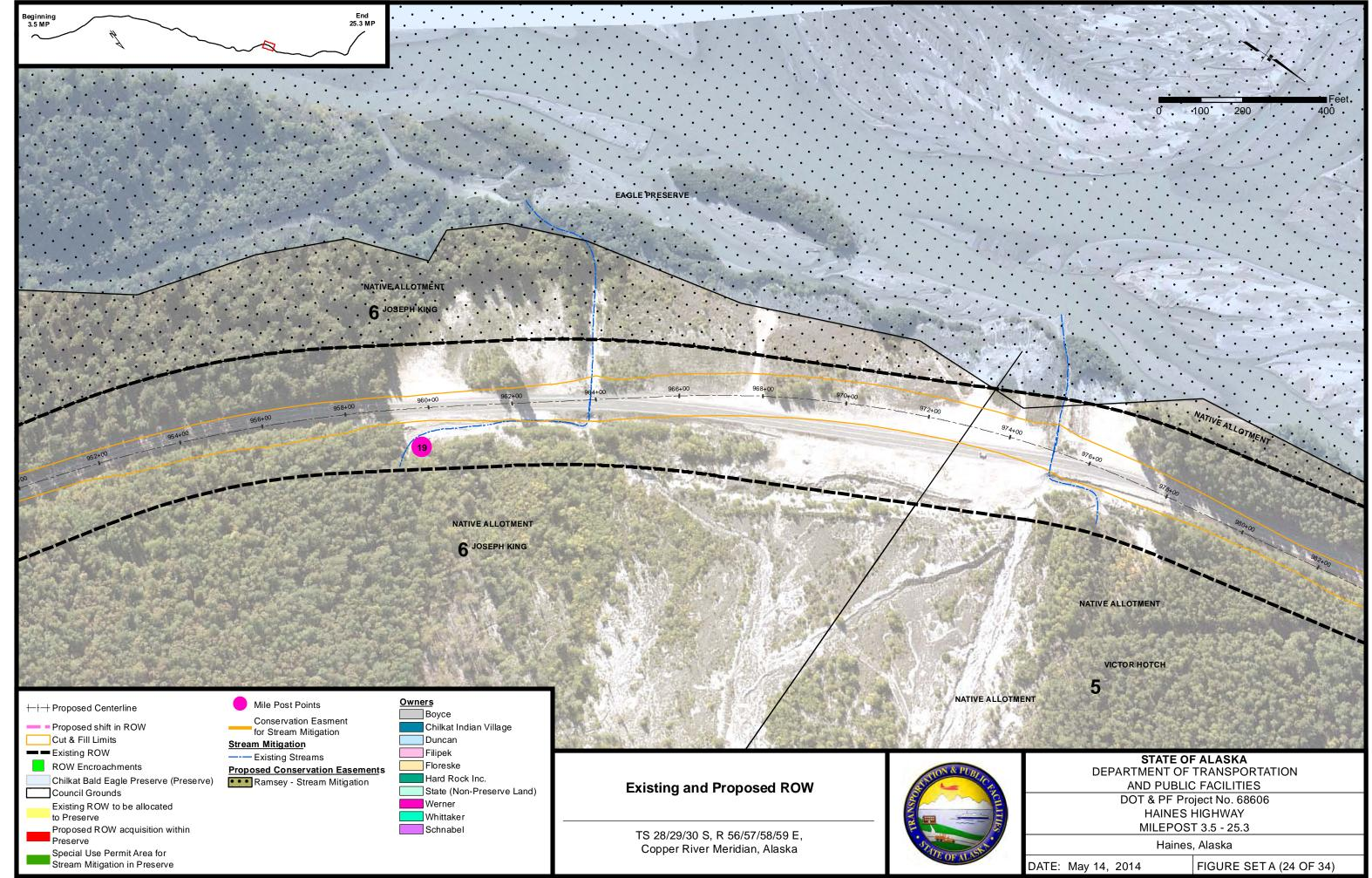
P:\Projects\D59119\GIS\ENV\ROW\ROW 5May2014.mxd May 14, 2014 9:25:06 AM User: charrington

DATE: May 14, 2014	FIGURE SET A (22 OF 34)
--------------------	-------------------------

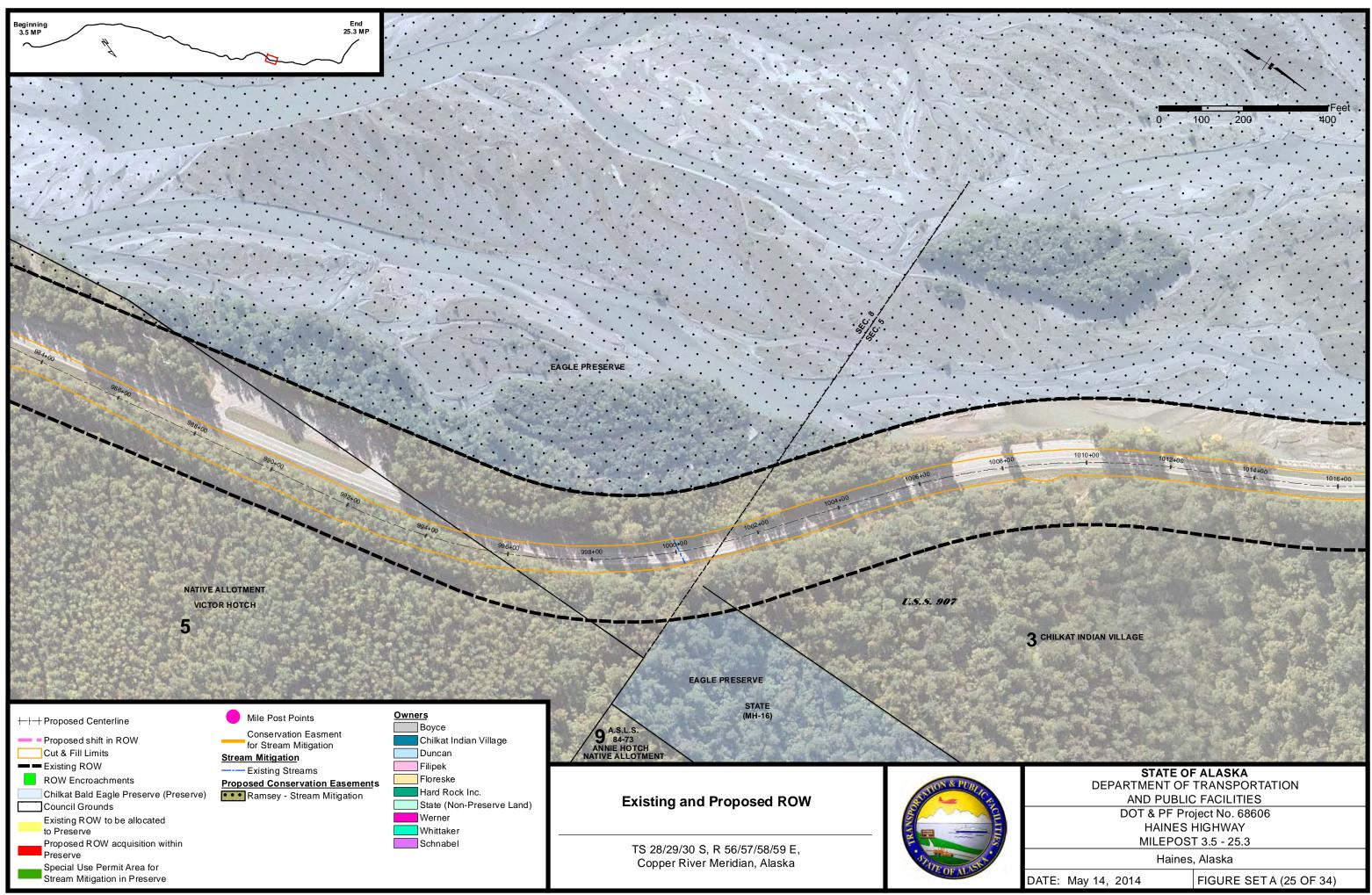


P:\Projects\D59119\GIS\ENV\ROW\ROW 5May2014.mxd May 14, 2014 9:25:36 AM User: charrington

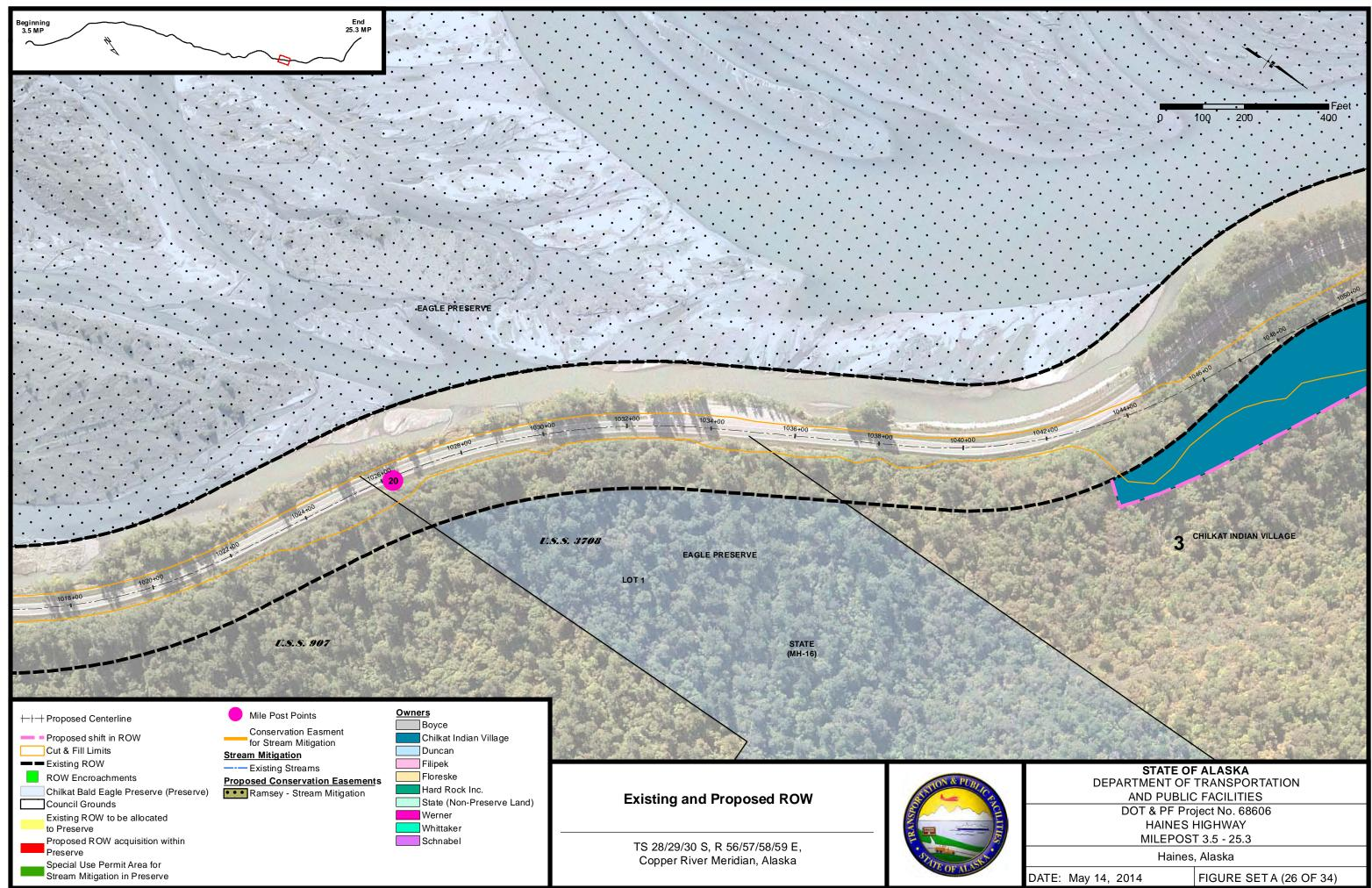
DATE: May 14, 2014 FIGURE SETA (23 OF	DATE:	May 14, 2014	FIGURE SETA (23 OF 34)
---------------------------------------	-------	--------------	------------------------



P:\Projects\D59119\GIS\ENV\ROW\ROW 5May2014.mxd May 14, 2014 9:26:02 AM User: charrington

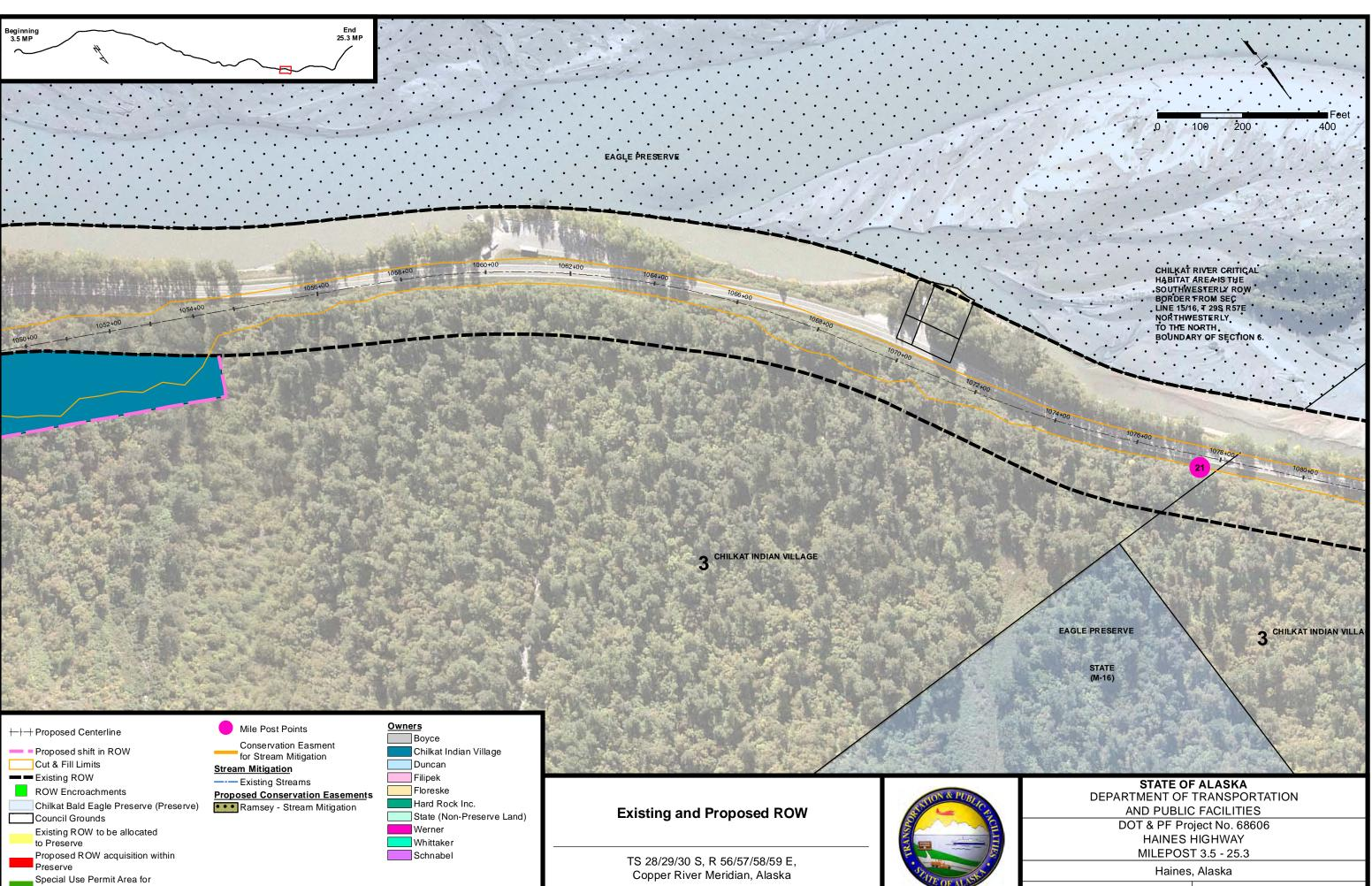


P:\Projects\D59119\GIS\ENV\ROW\ROW 5May2014.mxd May 14, 2014 9:26:30 AM User: charrington



P:\Projects\D59119\GIS\ENV\ROW\ROW 5May2014.mxd May 14, 2014 9:26:58 AM User: charrington

STATE OF ALASKA DEPARTMENT OF TRANSPORTATION		
AND PUBLIC FACILITIES DOT & PF Project No. 68606		
HAINES HIGHWAY		
MILEPOST 3.5 - 25.3		
Haines, Alaska		
DATE: May 14, 2014	FIGURE SET A (26 OF 34)	



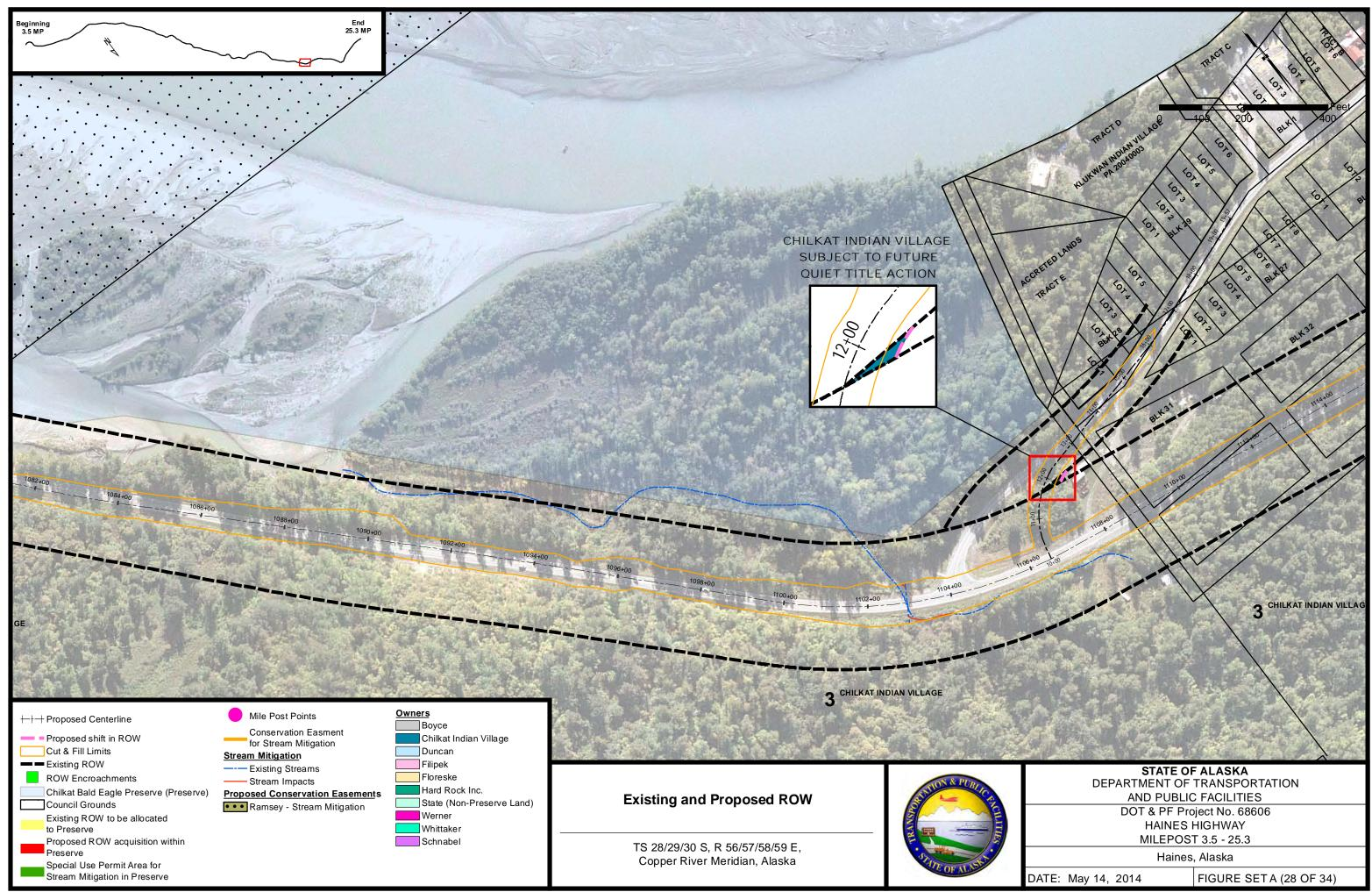


Copper River Meridian, Alaska

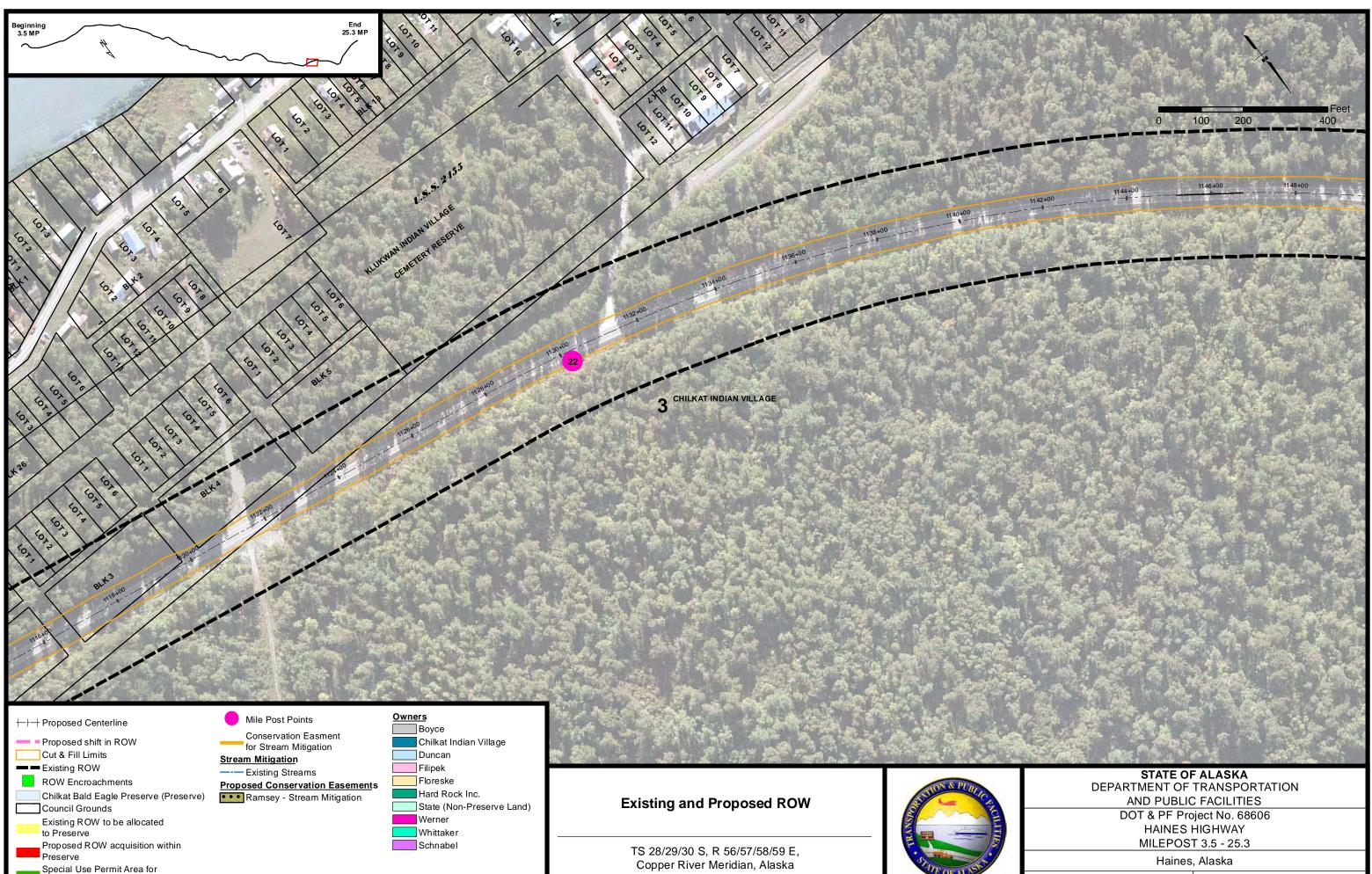
P:\Projects\D59119\GIS\ENV\ROW\ROW 5May2014.mxd May 14, 2014 9:27:30 AM User: charrington

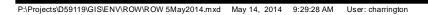
Stream Mitigation in Preserve

DATE: May 14, 2014	FIGURE SETA (27 OF 34)
--------------------	------------------------



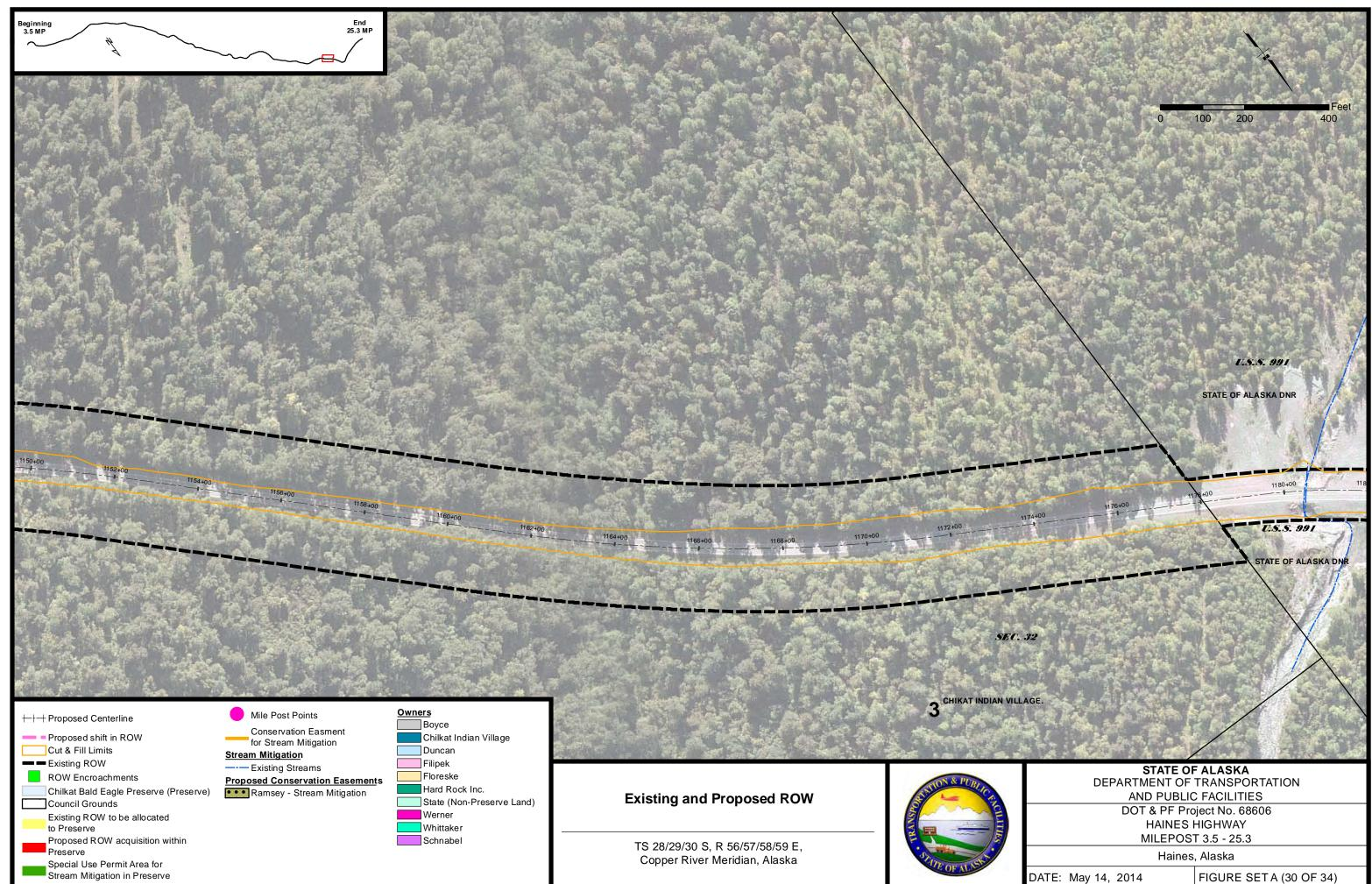
P:\Projects\D59119\GIS\ENV\ROW\ROW 5May2014.mxd May 14, 2014 9:35:42 AM User: charrington





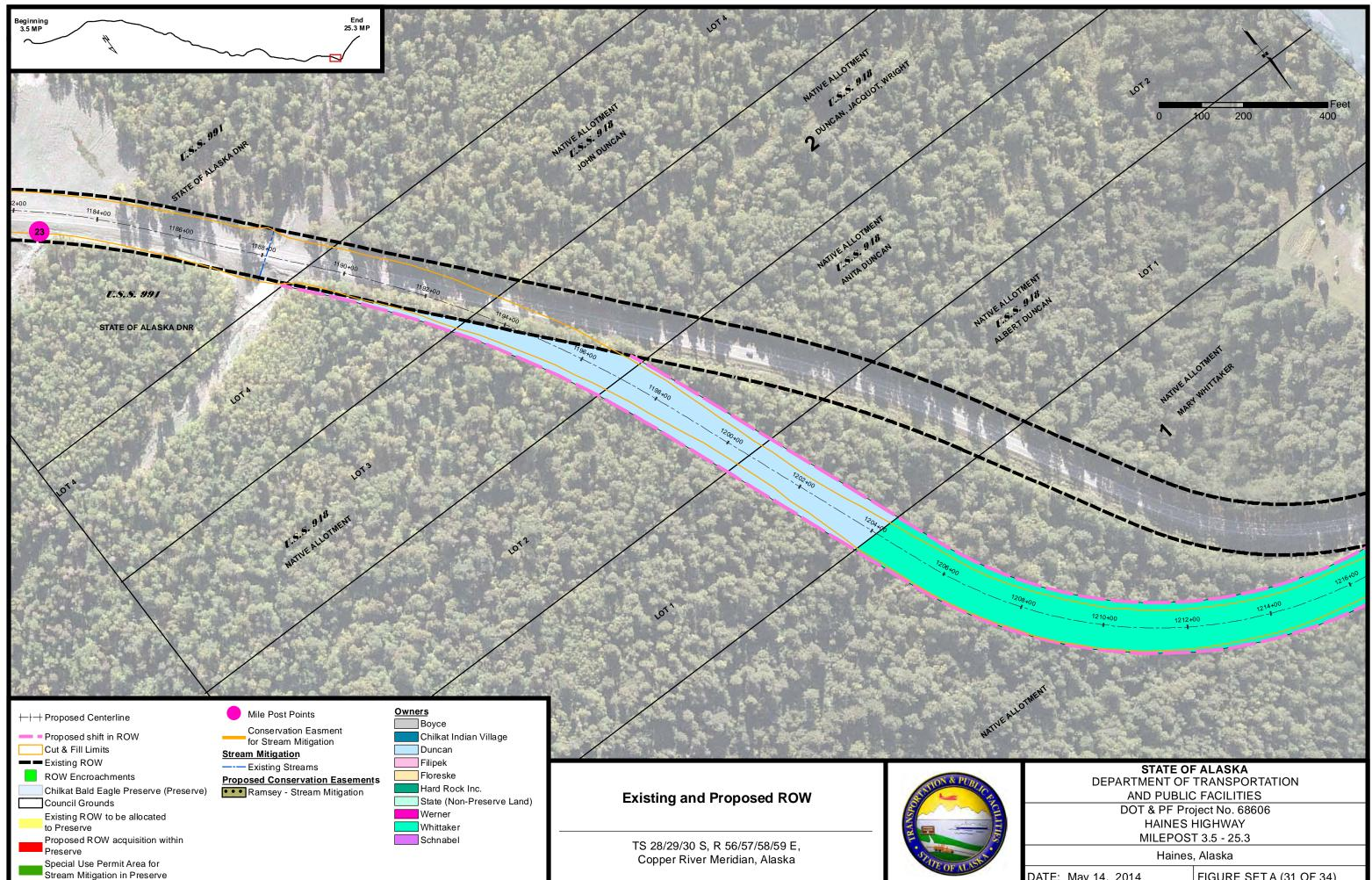
Stream Mitigation in Preserve

DATE: May 14, 2014	FIGURE SET A (29 OF 34)



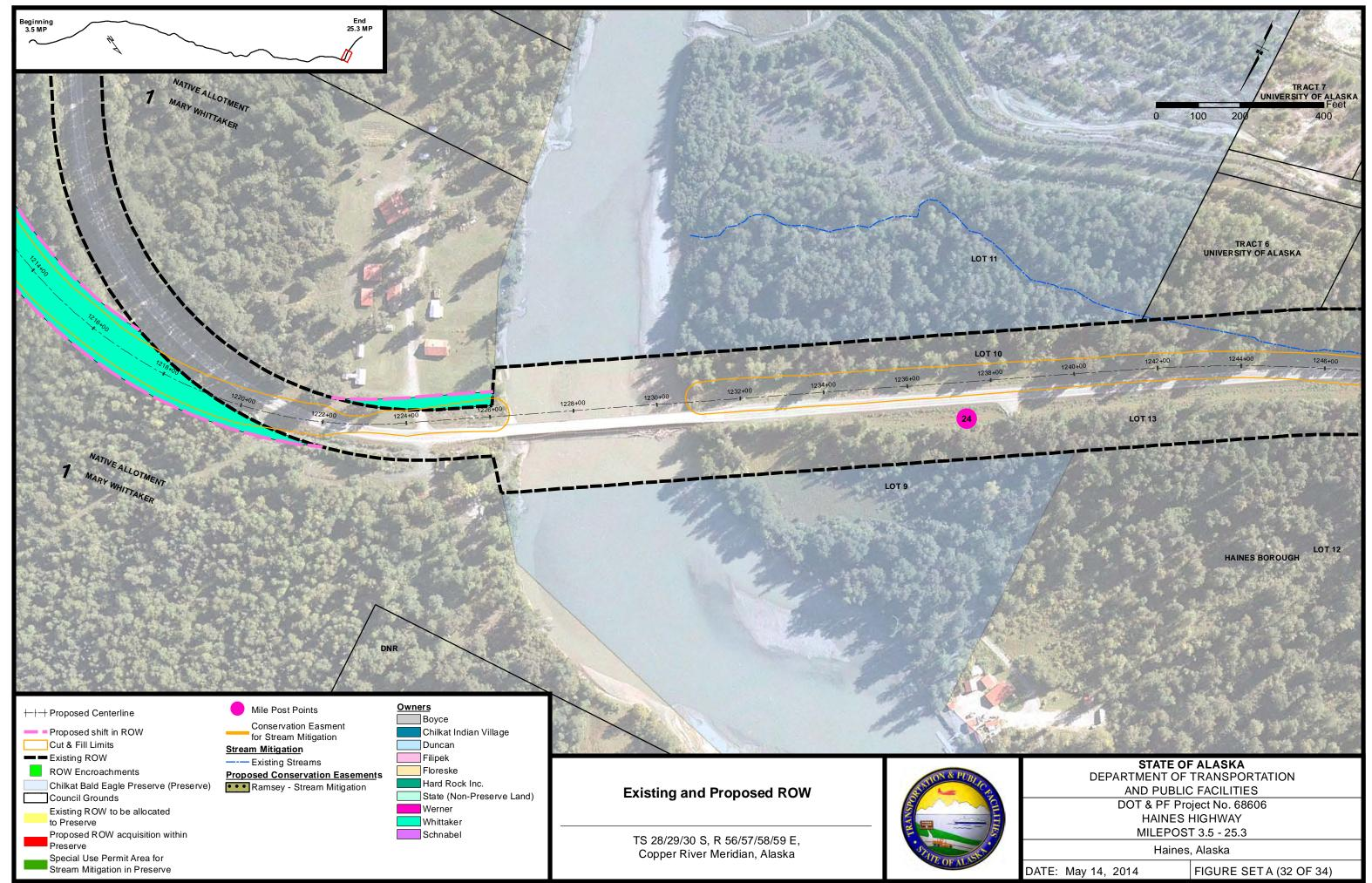
P:\Projects\D59119\GIS\ENV\ROW\ROW 5May2014.mxd May 14, 2014 9:30:01 AM User: charrington

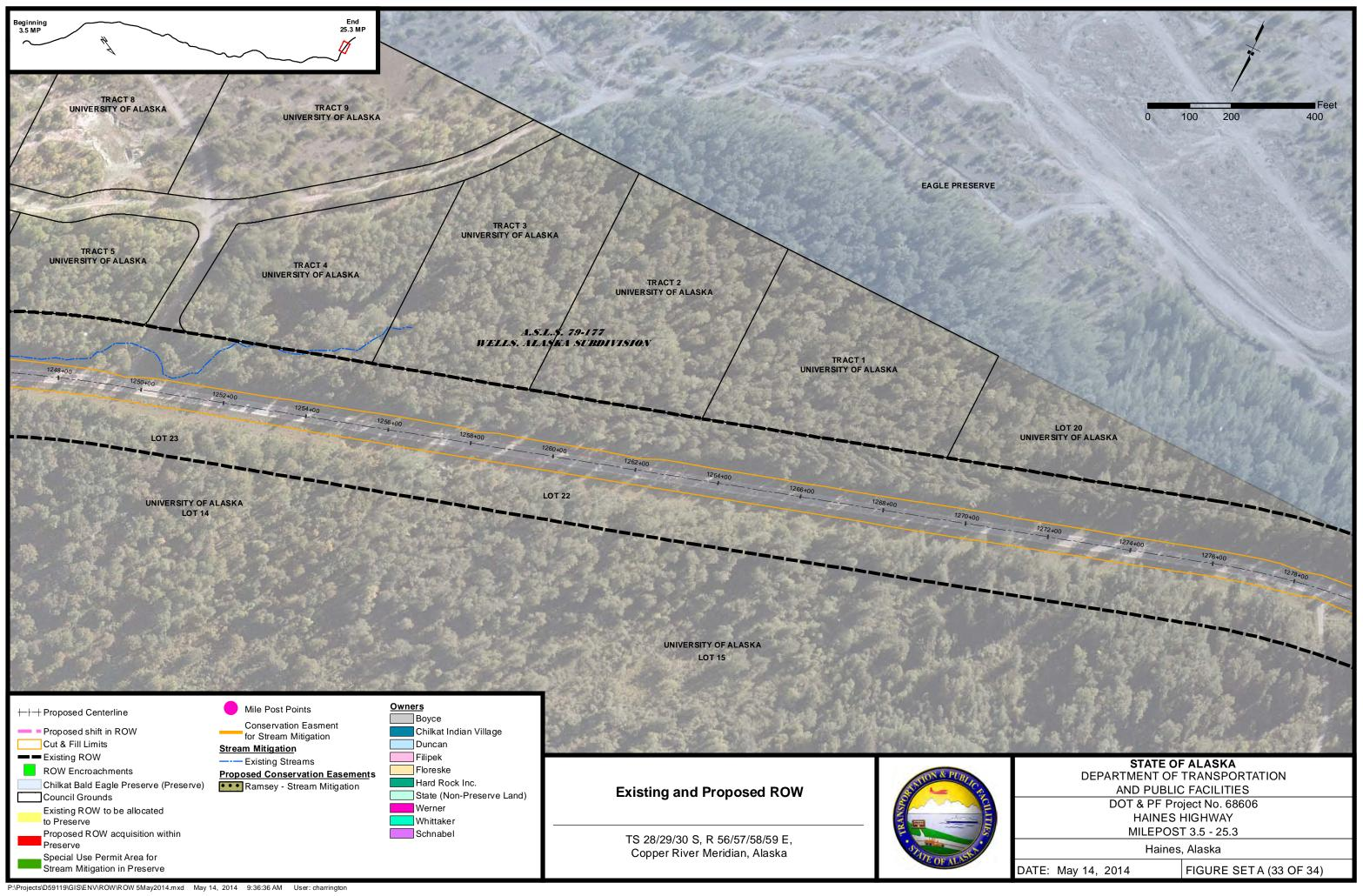
DATE: May 14, 2014	FIGURE SETA (30 OF 34)
--------------------	------------------------

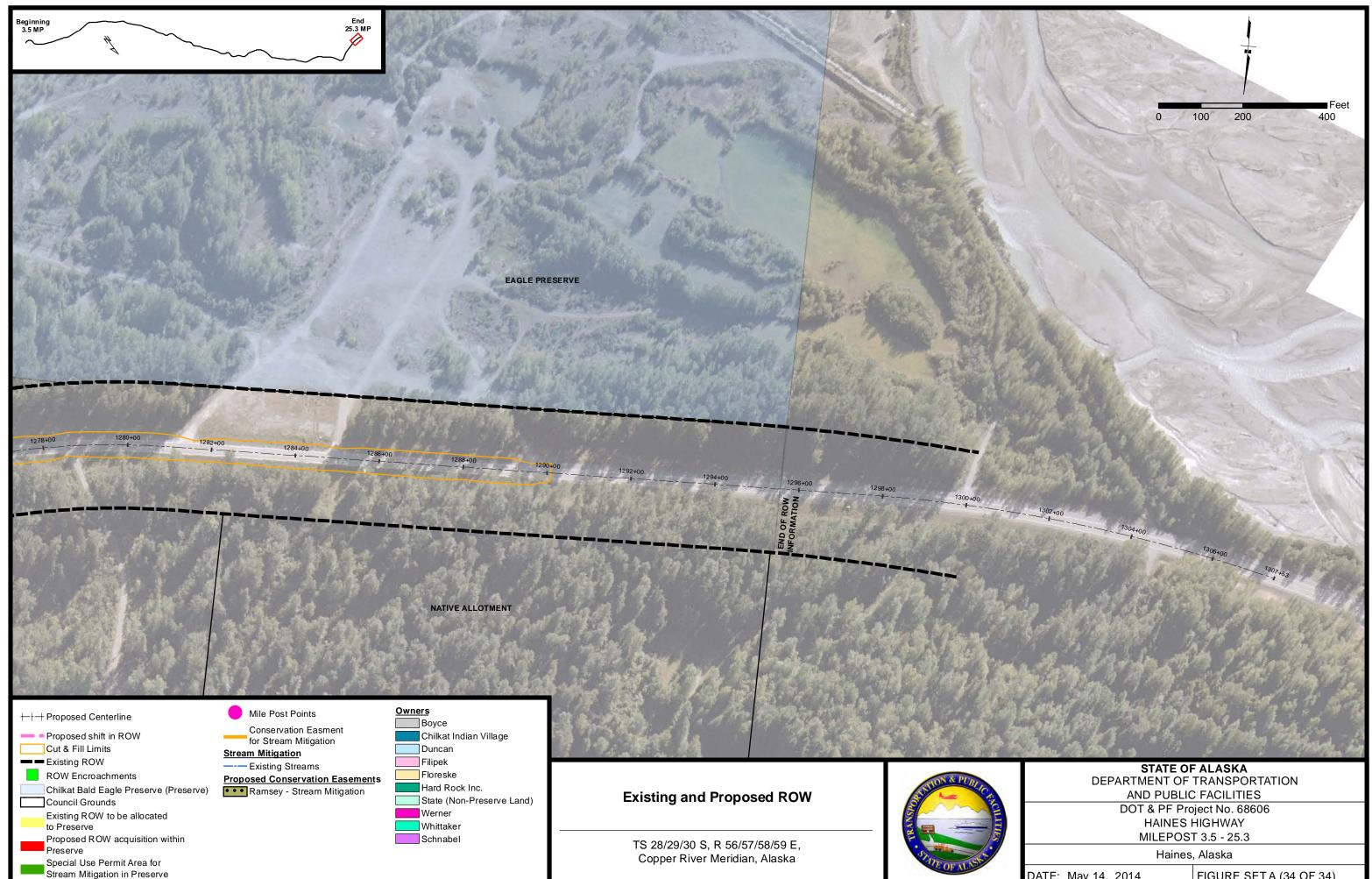


P:\Projects\D59119\GIS\ENV\ROW\ROW 5May2014.mxd May 14, 2014 9:30:31 AM User: charrington

DATE: May 14, 2014	FIGURE SETA (31 OF 34)
--------------------	------------------------







P:\Projects\D59119\GIS\ENV\ROW\ROW 5May2014.mxd May 14, 2014 9:36:51 AM User: charrington

DATE: May 14, 2014	FIGURE SETA (34 OF 34)
--------------------	------------------------