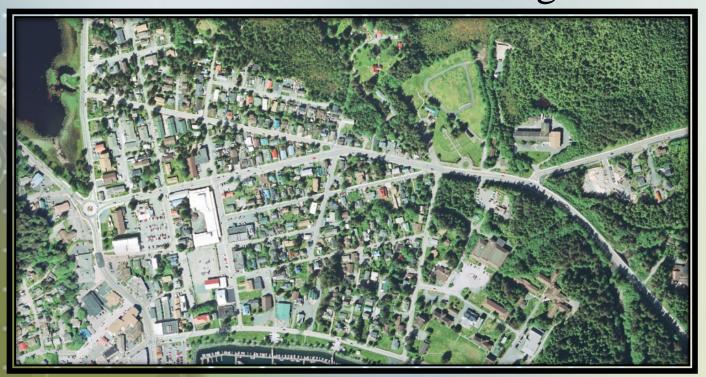


### Alaska DOT&PF

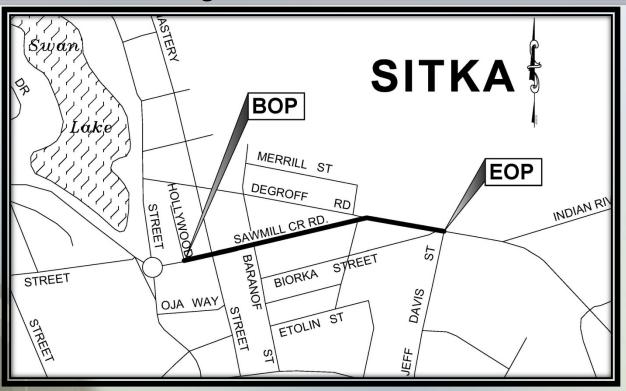


Keith Karpstein - Design Group Chief Loren Gehring - Engineering Manager Colleen Ivaniszek - Designer



# Sawmill Creek Road Project Limits





- Begin of Project (BOP): Hollywood Way
  - End of Project (EOP): Jeff Davis Street
    - Total length of project = 0.40 mile

### Sawmill Creek Road Proposed Improvements



#### **Road Improvements**

- Reconstruct pavement structural section
- DeGroff/SMC intersection redesign
- New storm drain system

#### **Pedestrian Improvements**

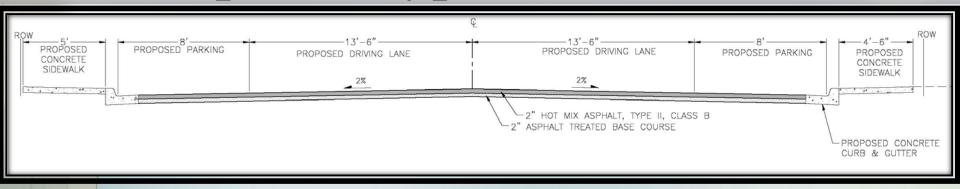
- ADA compliant sidewalks & curb ramps
- Relocate power poles out of sidewalk
- Pedestrian Way finder signs

#### **Bicycle Access Improvements**

- Widened lanes for shared access or dedicated bike lane (depending on alternative selected)
- Bicycle pavement markings
- Bicycle signs
- Bike path realignment at Jeff Davis Street

## Option 1 Proposed Typical Section

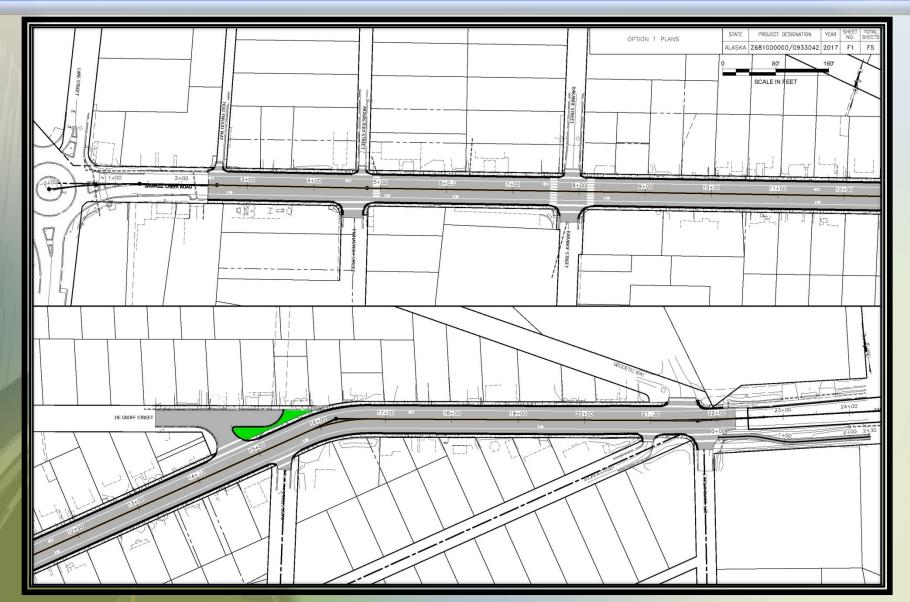




- Work will remain within the limits of the existing ROW
- Relocate power poles out of the ROW
- 13.5' driving lanes: widened for vehicle & bicycle use
- 8' parking lanes would remain on both sides of SMC
- ADA upgrades to the sidewalk and curb ramps

### Option 1 Plan View





# Option 1 Proposed Signs





#### **Bicycles May Use Full Lane**

- 1) This sign is used where there are no designated bicycle lanes
  - 2) Informs drivers that bicycles are likely to occupy the travel lane.

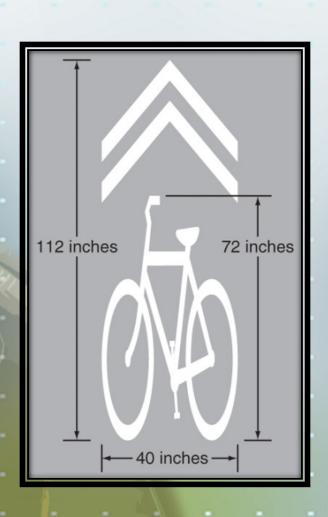


#### **Pedestrians Ahead**

Sign would be located inbound on SMC between IRR & Jeff Davis Street

# Option 1 Paint Markings



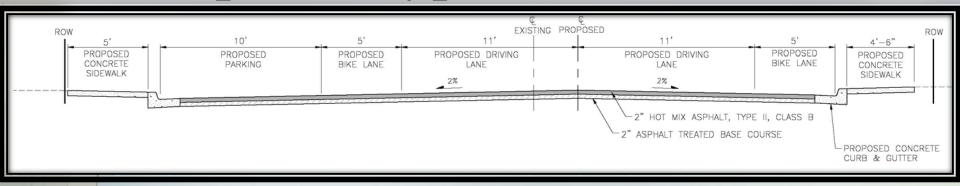


## **Shared Lane Pavement Marking**

- 1) Show bicyclists where they need to be on the road
- 2) Alert drivers that bicyclists are likely to occupy the travel lane

## Option 2 Proposed Typical Section





- Work would remain within the limits of the existing ROW
- Relocate power poles out of the ROW
- Eliminate parking from the south side of SMC
- 5' wide bike lanes on each side of SMC
- Driving lane widths would be reduced from 12' to 11'
- Centerline of the road would be realigned
- ADA upgrades to the sidewalk and curb ramps

## Option 2 Plan View





## Option 2 Proposed Signs







#### **Bike Lane Ahead & Bike Lane Ends**

Signs would be located at the BOP & EOP of the project.

#### **Bike Lane**

Signs would be located throughout the project limits

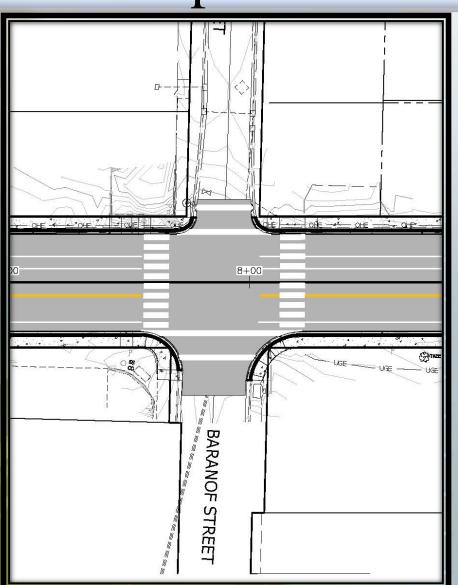


#### Pedestrians Ahead

Sign would be located inbound on SMC between IRR & Jeff Davis Street

## Option 2 Proposed Paint Markings





- Bicycle lane markings on each side of SMC (5' wide)
- Crosswalk paint markings
   (crossing SMC) located at
   Baranof & Monastery Streets
- Crosswalk paint markings (crossing all side streets)
- Realigned centerline markings

### Option 2 - Conceptual photo





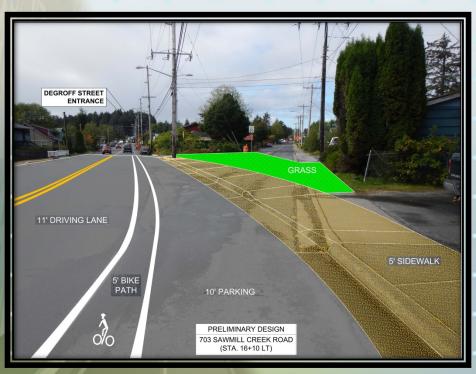


Proposed 11' driving lane, 5' bike path, 4.5' sidewalk

Existing driving lane & parking lane

### DeGroff Street & SMC Option 2 - Conceptual photo







11' driving lane, 5' bike path & 10' parking

Existing DeGroff/SMC intersection

### Proposed ADA Sidewalk at Geodetic Way - Conceptual photo

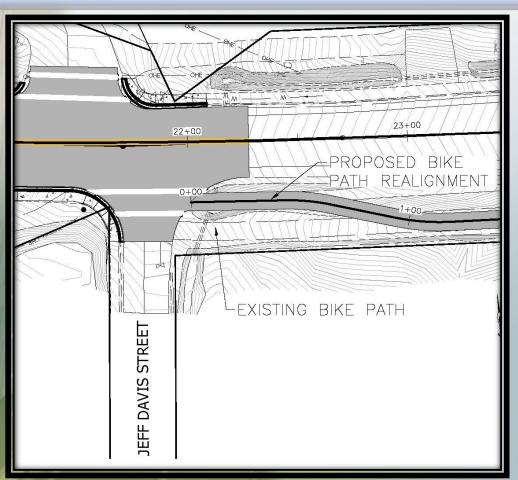




Proposed ADA sidewalk Existing conditions

## Realignment of the Bike Path at Jeff Davis Street





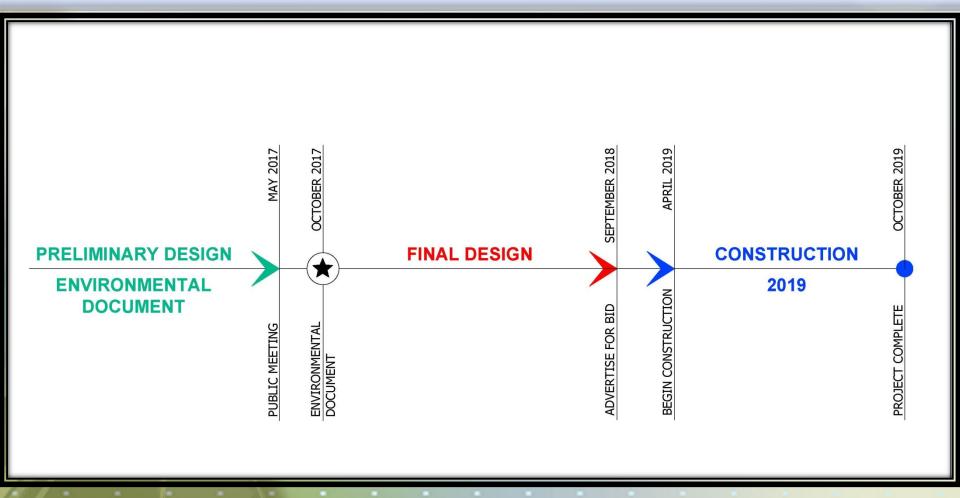


Existing bike path & crosswalk

Proposed bike path realignment

### Project Timeline





#### What's Next?



- DOT & PF is asking the Sitka Assembly to provide DOT with their preferred alternative for the SMC project
  - Option 1- Proposed Typical Section
  - Option 2 Proposed Typical Section

### Contact information



Keith.karpstein@alaska.gov 465-1796

Loren.gehring@alaska.gov 465-8189

Colleen.ivaniszek@alaska.gov 465-4436

THANK YOU